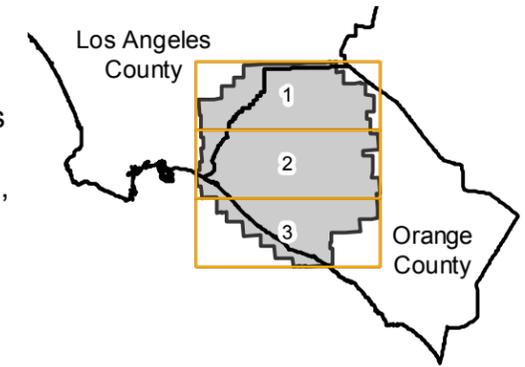


PAI-OC-55

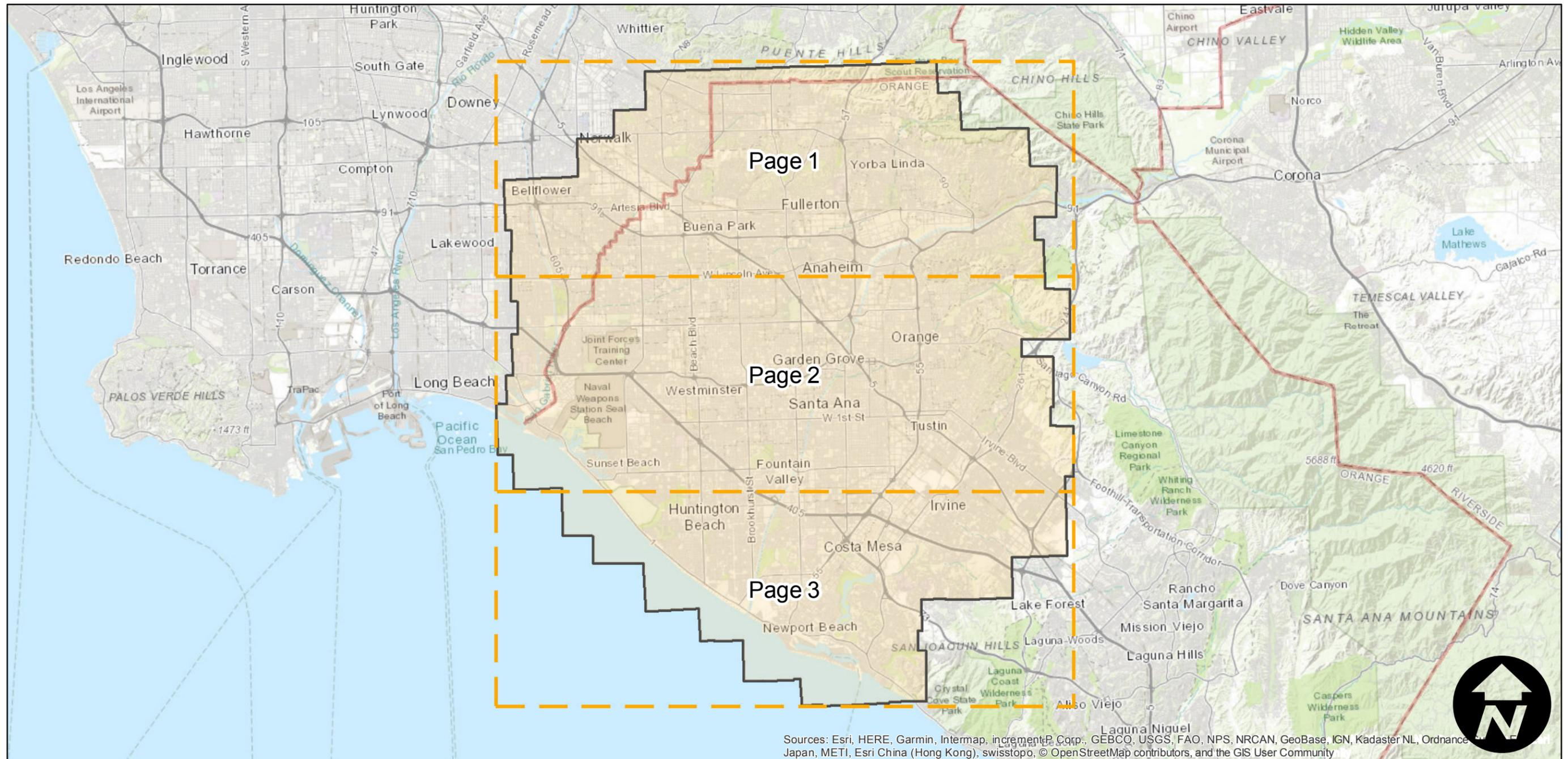
Counties: Orange, Los Angeles
Flight date(s): 08-19-1955 to 08-20-1955
Scale: 1:14,400
Overlap: 60%

Note: Coverage of northern and southern Orange County which includes Anaheim, Buena Park, Cerritos, Costa Mesa, Cypress, Fountain Valley, Fullerton, Huntington Beach, Irvine, La Habra, La Mirada, Newport Beach, Placentia, Sunset Beach, and more.

FLIGHT LOCATION



Complete Metadata:
<https://www.library.ucsb.edu/src/airphotos/aerial-photography-information>



Sources: Esri, HERE, Garmin, Intermap, increment P Corp., GEBCO, USGS, FAO, NPS, NRCAN, GeoBase, IGN, Kadaster NL, Ordnance Survey, Esri Japan, METI, Esri China (Hong Kong), swisstopo, © OpenStreetMap contributors, and the GIS User Community



Index to Aerial Photography
Page Key

Scale of this index: 1:270,000

PAI-OC-55

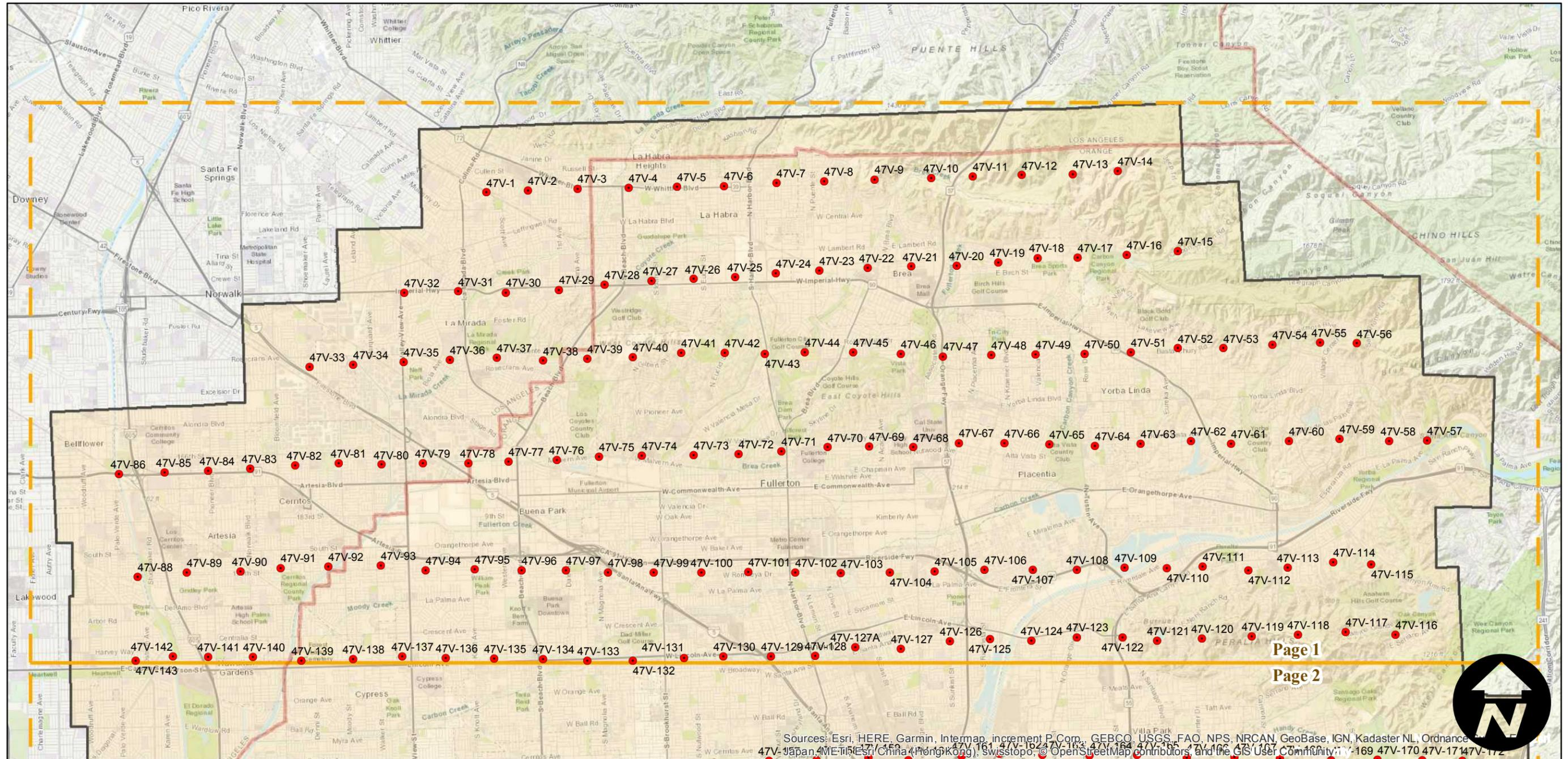
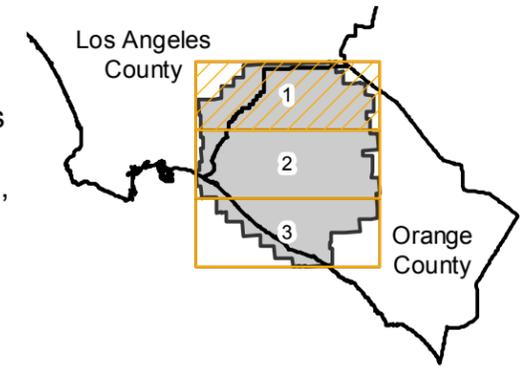
Counties: Orange, Los Angeles
 Flight date(s): 08-19-1955 to 08-20-1955
 Scale: 1:14,400
 Overlap: 60%

Complete Metadata:
<https://www.library.ucsb.edu/src/airphotos/aerial-photography-information>

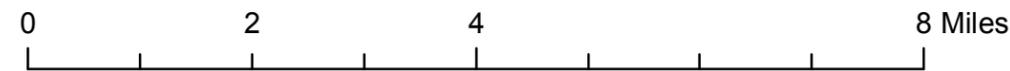
Note: Coverage of northern and southern Orange County which includes Anaheim, Buena Park, Cerritos, Costa Mesa, Cypress, Fountain Valley, Fullerton, Huntington Beach, Irvine, La Habra, La Mirada, Newport Beach, Placentia, Sunset Beach, and more.

- MIL owns frame
- MIL does not own frame

FLIGHT LOCATION



Sources: Esri, HERE, Garmin, Intermap, increment P Corp., GEBCO, USGS, FAO, NPS, NRCAN, GeoBase, IGN, Kadaster NL, Ordnance Survey, Esri, DeLorme, Swisstopo, © OpenStreetMap contributors, and the GIS User Community



Index to Aerial Photography
 Page 1 of 3

Scale of this index: 1:103,500

PAI-OC-55

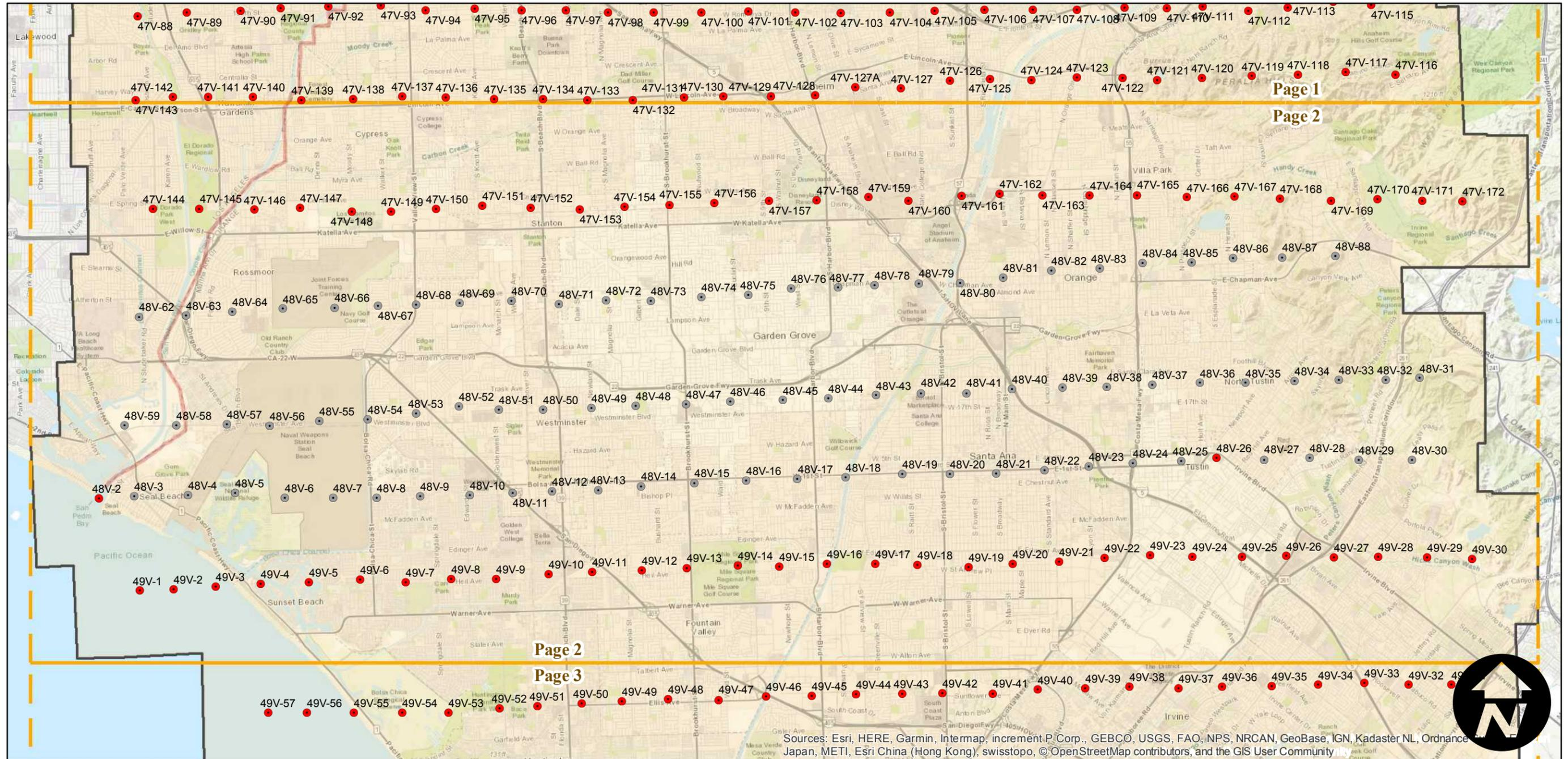
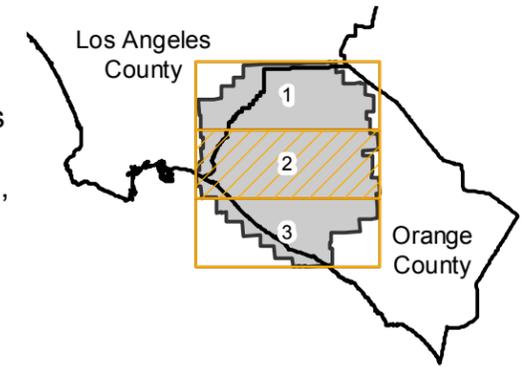
Counties: Orange, Los Angeles
Flight date(s): 08-19-1955 to 08-20-1955
Scale: 1:14,400
Overlap: 60%

Complete Metadata:
<https://www.library.ucsb.edu/src/airphotos/aerial-photography-information>


Note: Coverage of northern and southern Orange County which includes Anaheim, Buena Park, Cerritos, Costa Mesa, Cypress, Fountain Valley, Fullerton, Huntington Beach, Irvine, La Habra, La Mirada, Newport Beach, Placentia, Sunset Beach, and more.

- MIL owns frame
- MIL does not own frame

FLIGHT LOCATION



Sources: Esri, HERE, Garmin, Intermap, increment P Corp., GEBCO, USGS, FAO, NPS, NRCAN, GeoBase, IGN, Kadaster NL, Ordnance Survey, Esri Japan, METI, Esri China (Hong Kong), swisstopo, © OpenStreetMap contributors, and the GIS User Community



Index to Aerial Photography
Page 2 of 3

Scale of this index: 1:103,500



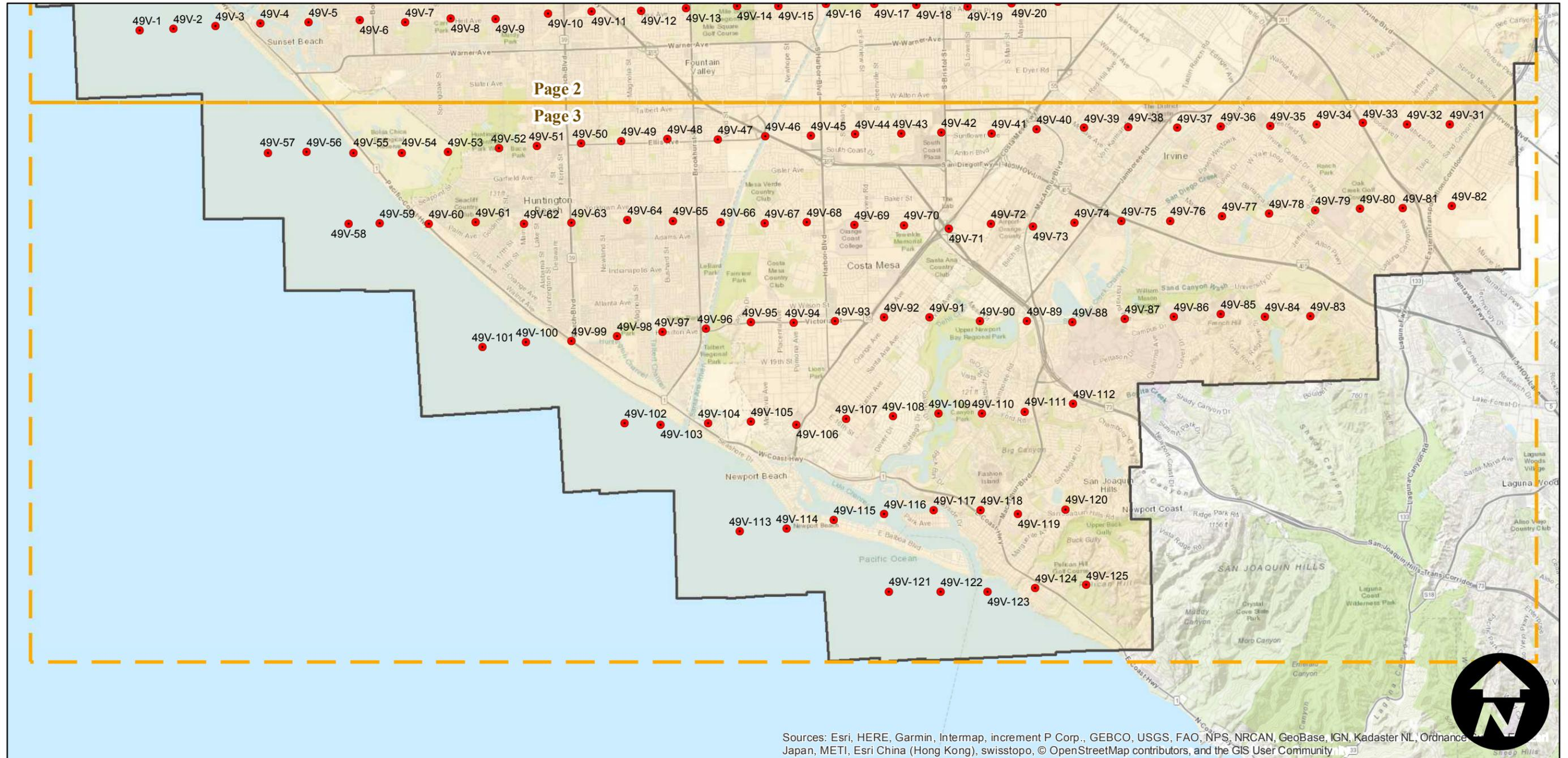
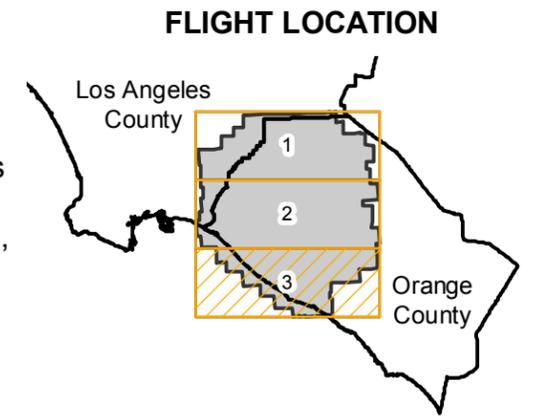
PAI-OC-55

Counties: Orange, Los Angeles
Flight date(s): 08-19-1955 to 08-20-1955
Scale: 1:14,400
Overlap: 60%

Complete Metadata:
<https://www.library.ucsb.edu/src/airphotos/aerial-photography-information>

Note: Coverage of northern and southern Orange County which includes Anaheim, Buena Park, Cerritos, Costa Mesa, Cypress, Fountain Valley, Fullerton, Huntington Beach, Irvine, La Habra, La Mirada, Newport Beach, Placentia, Sunset Beach, and more.

- MIL owns frame
- MIL does not own frame



Sources: Esri, HERE, Garmin, Intermap, increment P Corp., GEBCO, USGS, FAO, NPS, NRCAN, GeoBase, IGN, Kadaster NL, Ordnance Survey, Esri Japan, METI, Esri China (Hong Kong), swisstopo, © OpenStreetMap contributors, and the GIS User Community

0 2 4 8 Miles

Index to Aerial Photography
Page 3 of 3

Scale of this index: 1:103,500