Counties: Monterey, San Mateo, Santa Cruz, San Benito, Santa Clara

Flight date(s): 05-01-1957 to 06-30-1957

10

20 Miles

Scale: 1: 24,000 Overlap: 60%

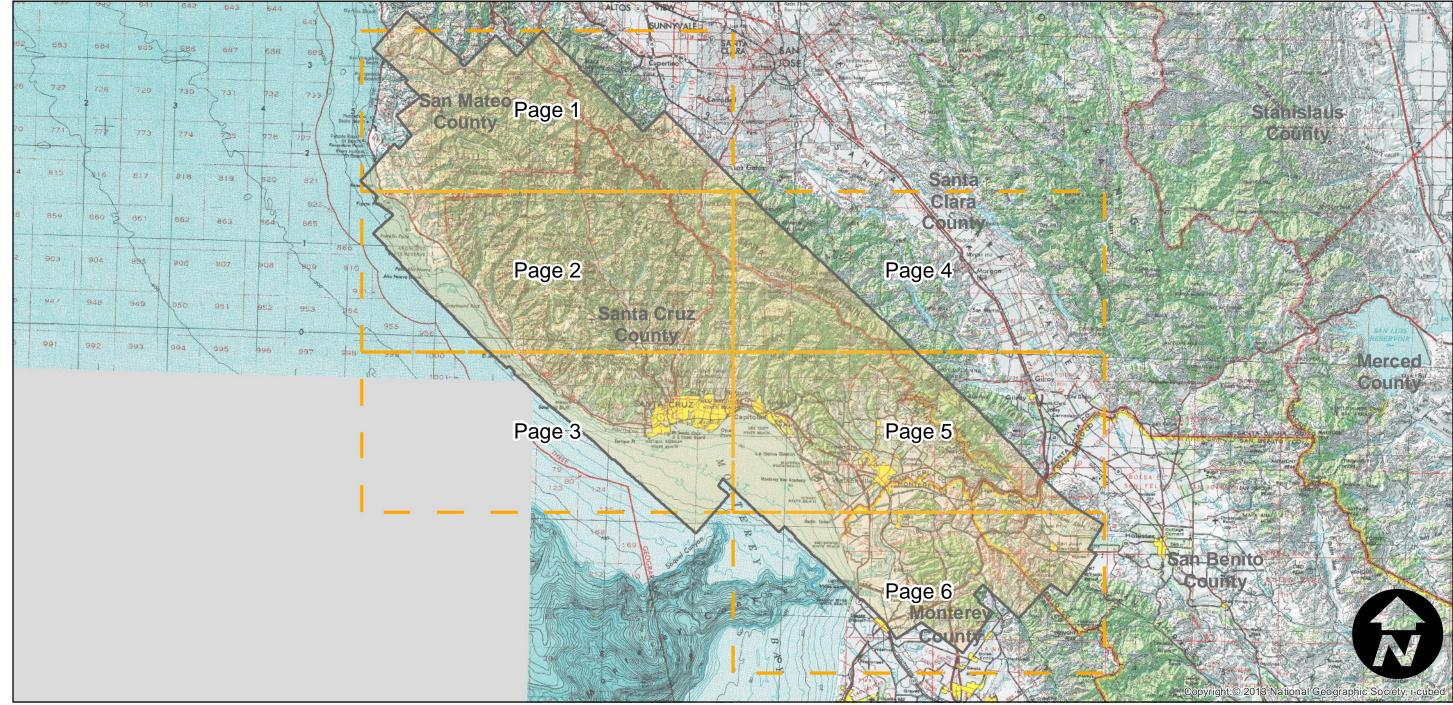
Complete Metadata:

http://www.library.ucsb.edu/mil/aerial-photography-tools

Note: Vicinity of Butano State Park. Not all imagery from original flight held in MIL's collection. Imagery acquired from Whittier College, January 2013.



Scale of this index: 1:425,000



Index to Aerial Photography

Page Key

Counties: Monterey, San Mateo, Santa Cruz, San Benito, Santa Clara Flight date(s): 05-01-1957 to 06-30-1957

Scale: 1: 24,000 Overlap: 60%

Complete Metadata:

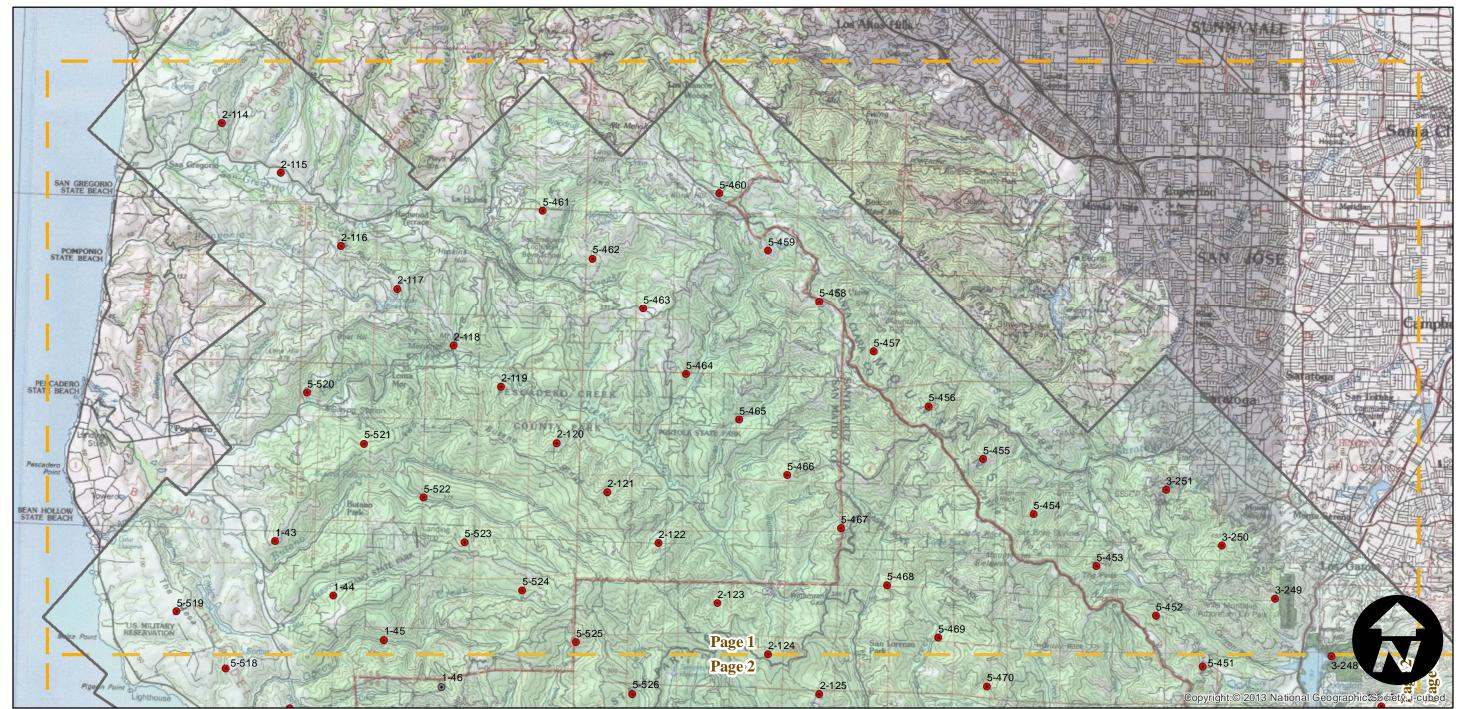
http://www.library.ucsb.edu/mil/aerial-photography-tools

Note: Vicinity of Butano State Park. Not all imagery from original flight held in MIL's collection. Imagery acquired from Whittier College, January 2013.

- MIL owns frame
- MIL does not own frame



Scale of this index: 1:115,000



Index to Aerial Photography

Page 1 of 6

2

Counties: Monterey, San Mateo, Santa Cruz, San Benito, Santa Clara

Flight date(s): 05-01-1957 to 06-30-1957

Scale: 1: 24,000 Overlap: 60%

Complete Metadata:

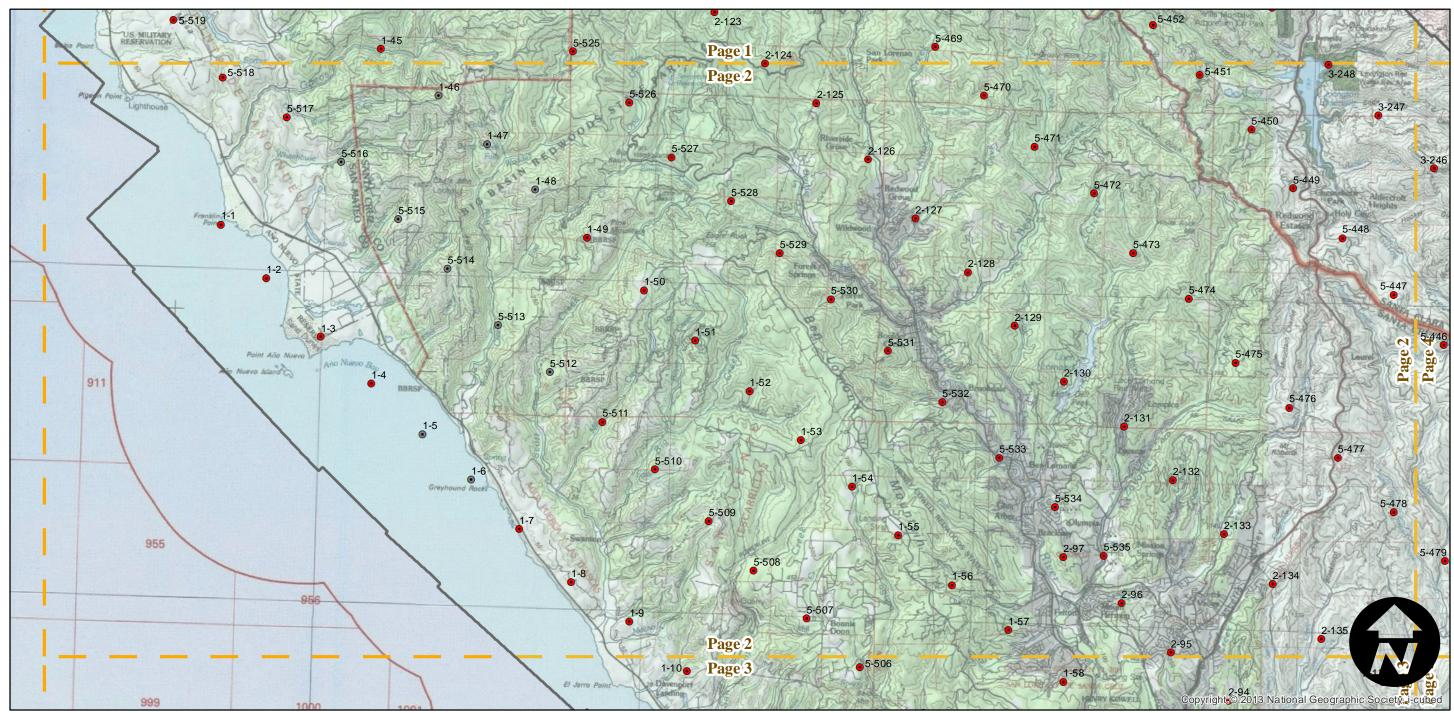
http://www.library.ucsb.edu/mil/aerial-photography-tools

Note: Vicinity of Butano State Park. Not all imagery from original flight held in MIL's collection. Imagery acquired from Whittier College, January 2013.

- MIL owns frame
- MIL does not own frame



Scale of this index: 1:115,000



Index to Aerial Photography

Page 2 of 6

Counties: Monterey, San Mateo, Santa Cruz, San Benito, Santa Clara

Flight date(s): 05-01-1957 to 06-30-1957

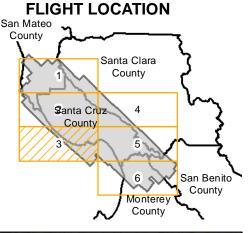
Scale: 1: 24,000 Overlap: 60%

Complete Metadata:

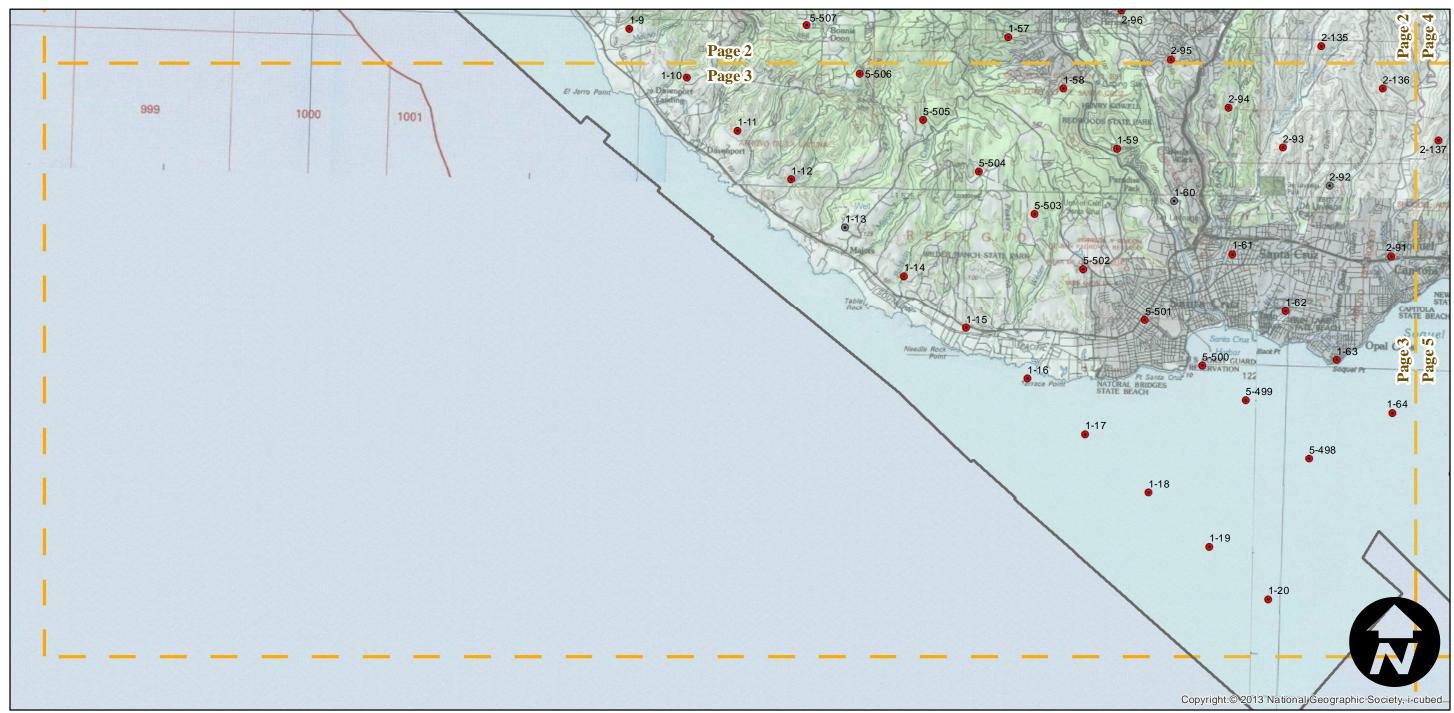
http://www.library.ucsb.edu/mil/aerial-photography-tools

Note: Vicinity of Butano State Park. Not all imagery from original flight held in MIL's collection. Imagery acquired from Whittier College, January 2013.

- MIL owns frame
- MIL does not own frame



Scale of this index: 1:115,000



Index to Aerial Photography

Page 3 of 6

Counties: Monterey, San Mateo, Santa Cruz, San Benito, Santa Clara Flight date(s): 05-01-1957 to 06-30-1957

Scale: 1: 24,000 Overlap: 60%

Complete Metadata:

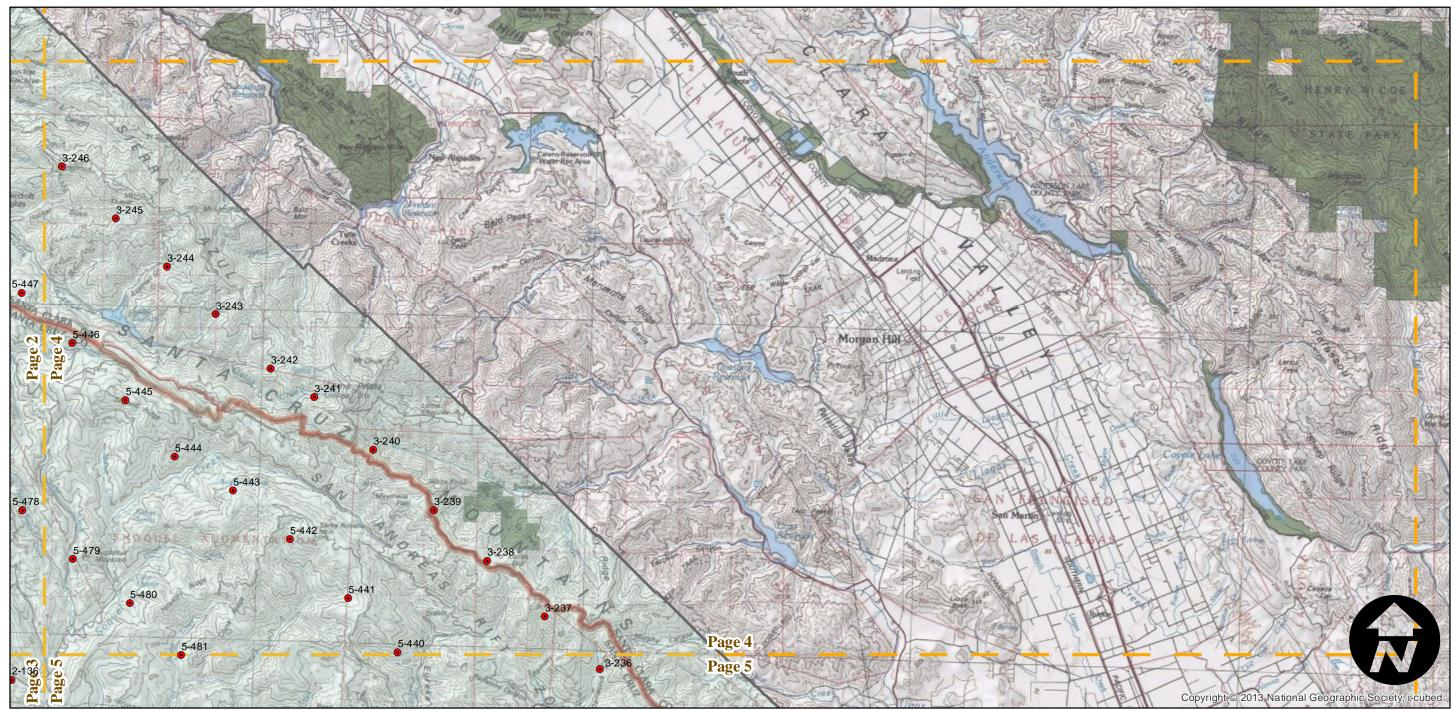
http://www.library.ucsb.edu/mil/aerial-photography-tools

Note: Vicinity of Butano State Park. Not all imagery from original flight held in MIL's collection. Imagery acquired from Whittier College, January 2013.

- MIL owns frame
- MIL does not own frame



Scale of this index: 1:115,000



Index to Aerial Photography

Page 4 of 6

Counties: Monterey, San Mateo, Santa Cruz, San Benito, Santa Clara

Flight date(s): 05-01-1957 to 06-30-1957

Scale: 1: 24,000 Overlap: 60%

Complete Metadata:

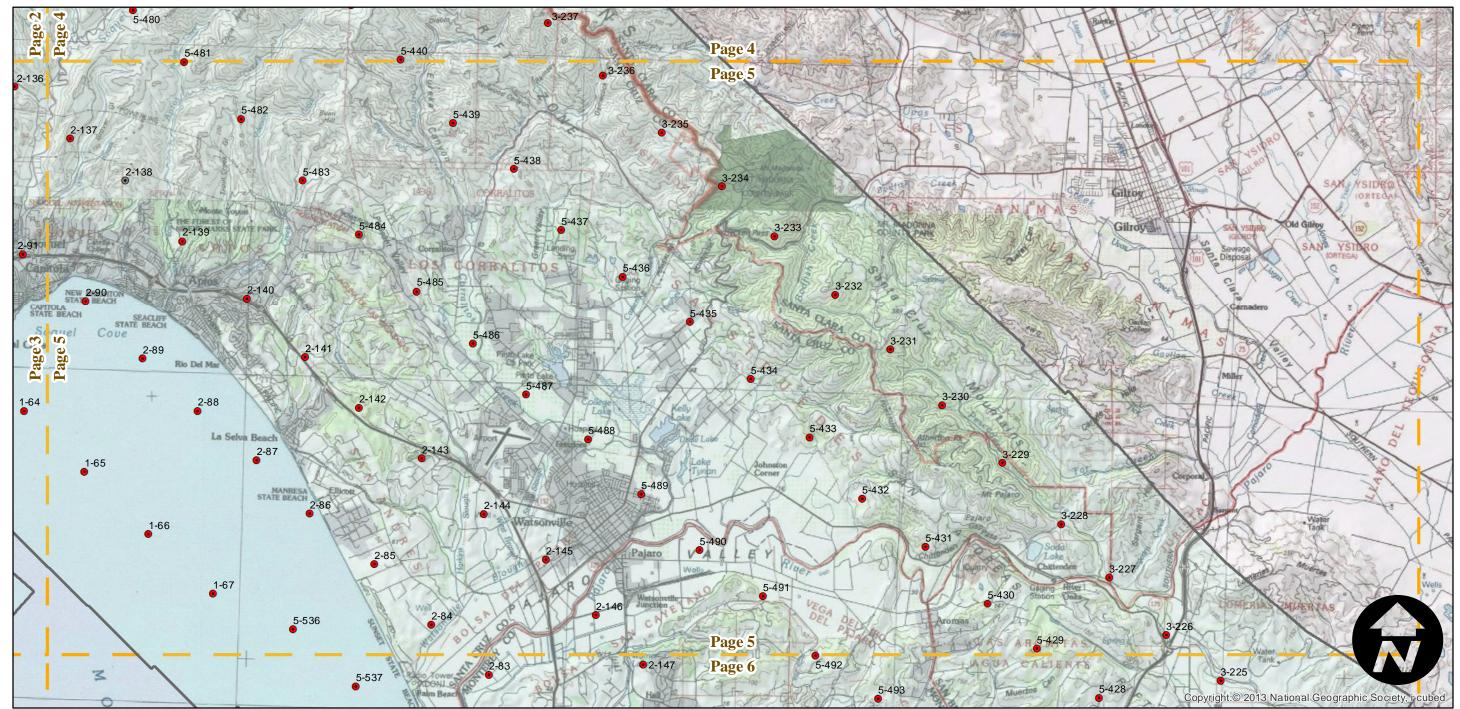
http://www.library.ucsb.edu/mil/aerial-photography-tools

Note: Vicinity of Butano State Park. Not all imagery from original flight held in MIL's collection. Imagery acquired from Whittier College, January 2013.

- MIL owns frame
- MIL does not own frame



Scale of this index: 1:115,000



Index to Aerial Photography

Page 5 of 6

Counties: Monterey, San Mateo, Santa Cruz, San Benito, Santa Clara

Flight date(s): 05-01-1957 to 06-30-1957

Scale: 1: 24,000 Overlap: 60%

Complete Metadata:

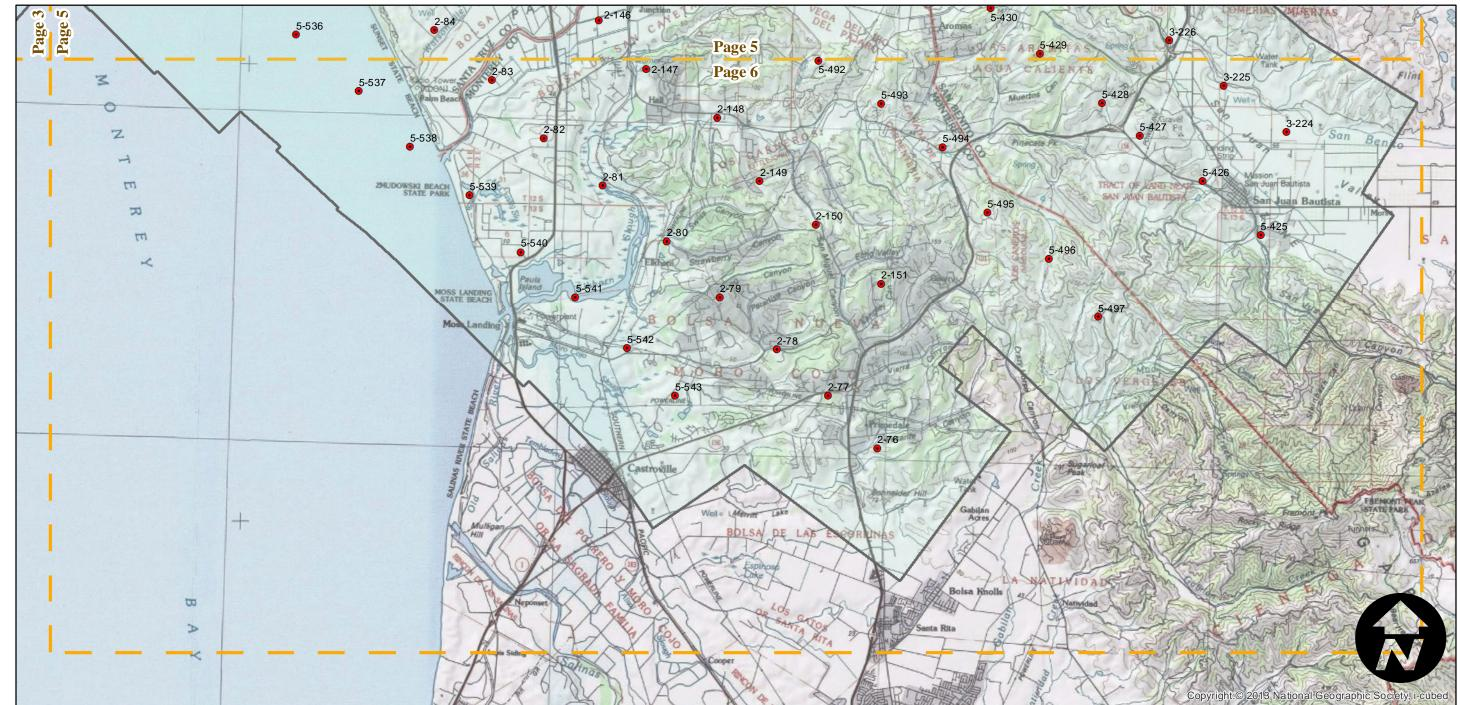
http://www.library.ucsb.edu/mil/aerial-photography-tools

Note: Vicinity of Butano State Park. Not all imagery from original flight held in MIL's collection. Imagery acquired from Whittier College, January 2013.

- MIL owns frame
- MIL does not own frame



Scale of this index: 1:115,000



Index to Aerial Photography

Page 6 of 6