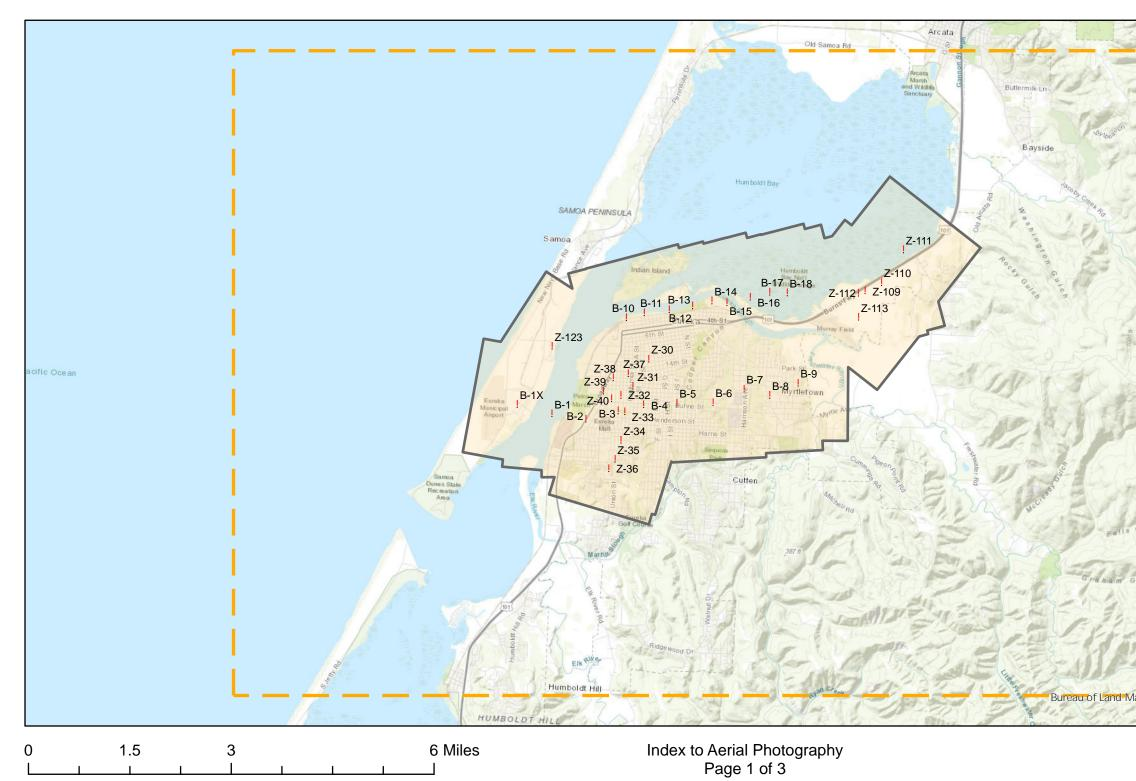
C-1680 (1:12K)

Counties: Humboldt, Mendocino Flight date(s): 08-26-1931 Scale: 1:12,000 Overlap: 60%

Complete Metadata:

https://www.library.ucsb.edu/src/airphotos/aerial-photography-information

Note Arcata, Eureka and Willits. Copy negatives acquired from Teledyne, Inc., 1986 were made from original nitrate film. Prints acquired from Whittier College, January 2013. Nitrate negatives scanned March 2015.



FLIGHT LOCATION Humboldt County 23 Mendocino County Page 1 Bureau of Land Management, Esri, HERE, Garmin, USGS, METI/NASA USDA

Scale of this index: 1:90,000

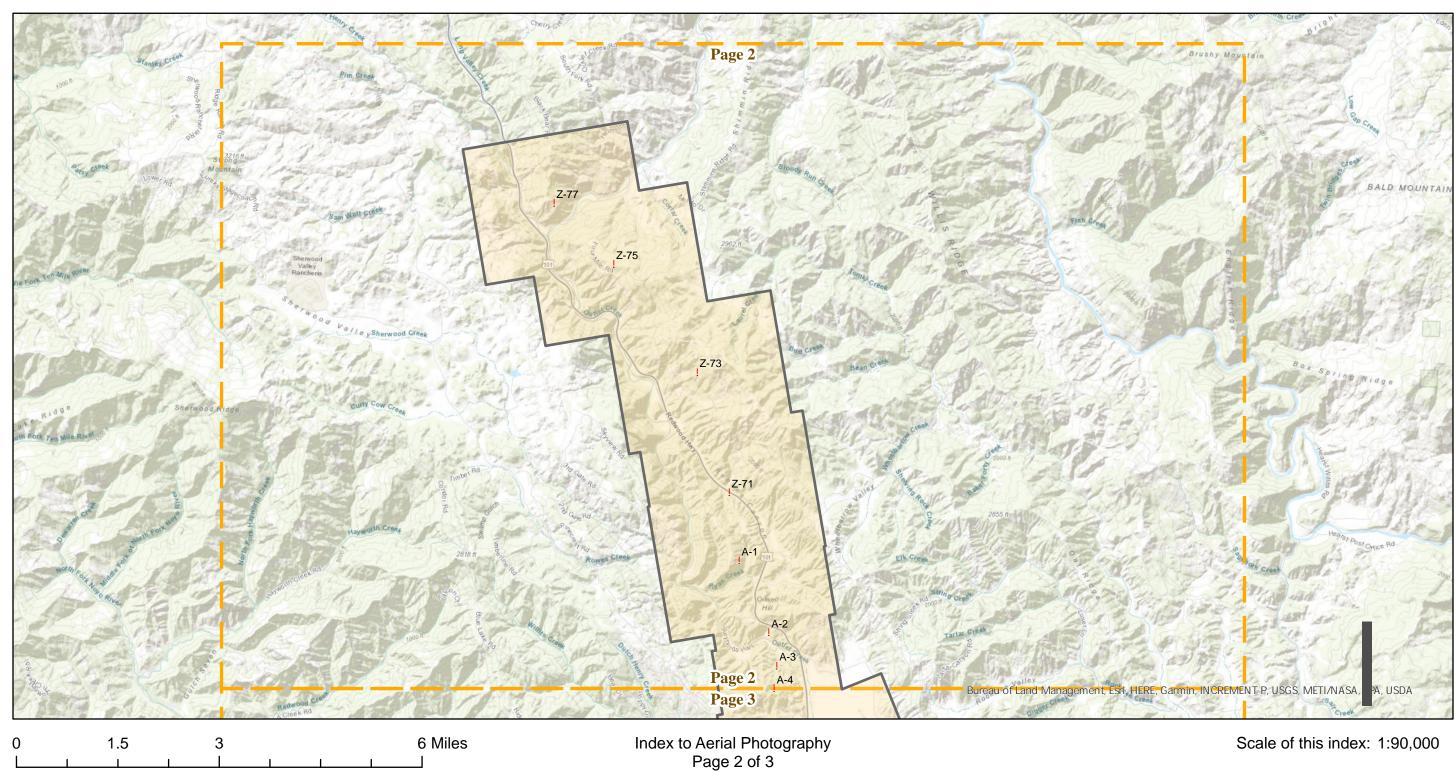
C-1680 (1:12K)

Counties: Humboldt, Mendocino Flight date(s): 08-26-1931 Scale: 1:12,000 Overlap: 60%

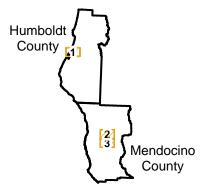
Complete Metadata:

https://www.library.ucsb.edu/src/airphotos/aerial-photography-information

Note Arcata, Eureka and Willits. Copy negatives acquired from Teledyne, Inc., 1986 were made from original nitrate film. Prints acquired from Whittier College, January 2013. Nitrate negatives scanned March 2015.



FLIGHT LOCATION



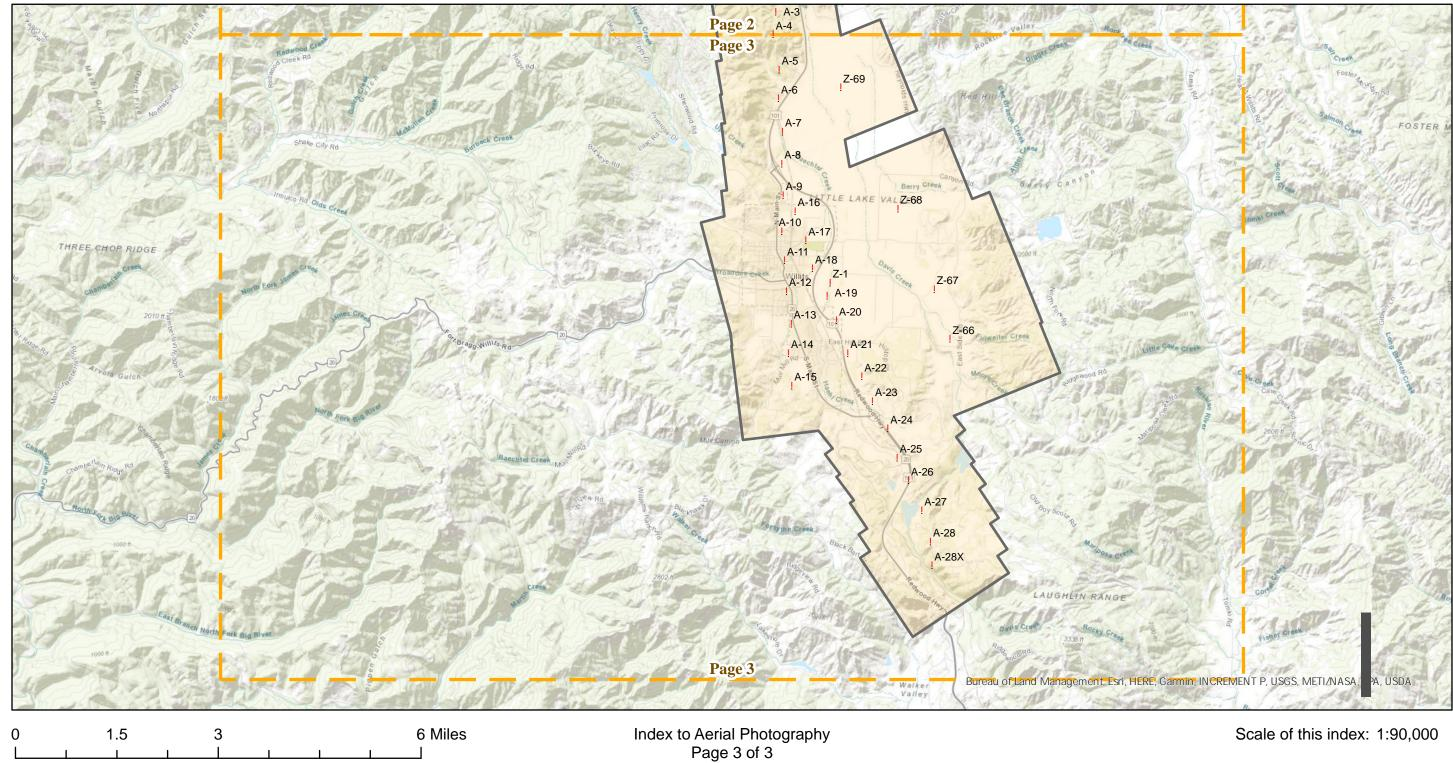
C-1680 (1:12K)

Counties: Humboldt, Mendocino Flight date(s): 08-26-1931 Scale: 1:12,000 Overlap: 60%

Complete Metadata:

https://www.library.ucsb.edu/src/airphotos/aerial-photography-information

Note Arcata, Eureka and Willits. Copy negatives acquired from Teledyne, Inc., 1986 were made from original nitrate film. Prints acquired from Whittier College, January 2013. Nitrate negatives scanned March 2015.



FLIGHT LOCATION

