

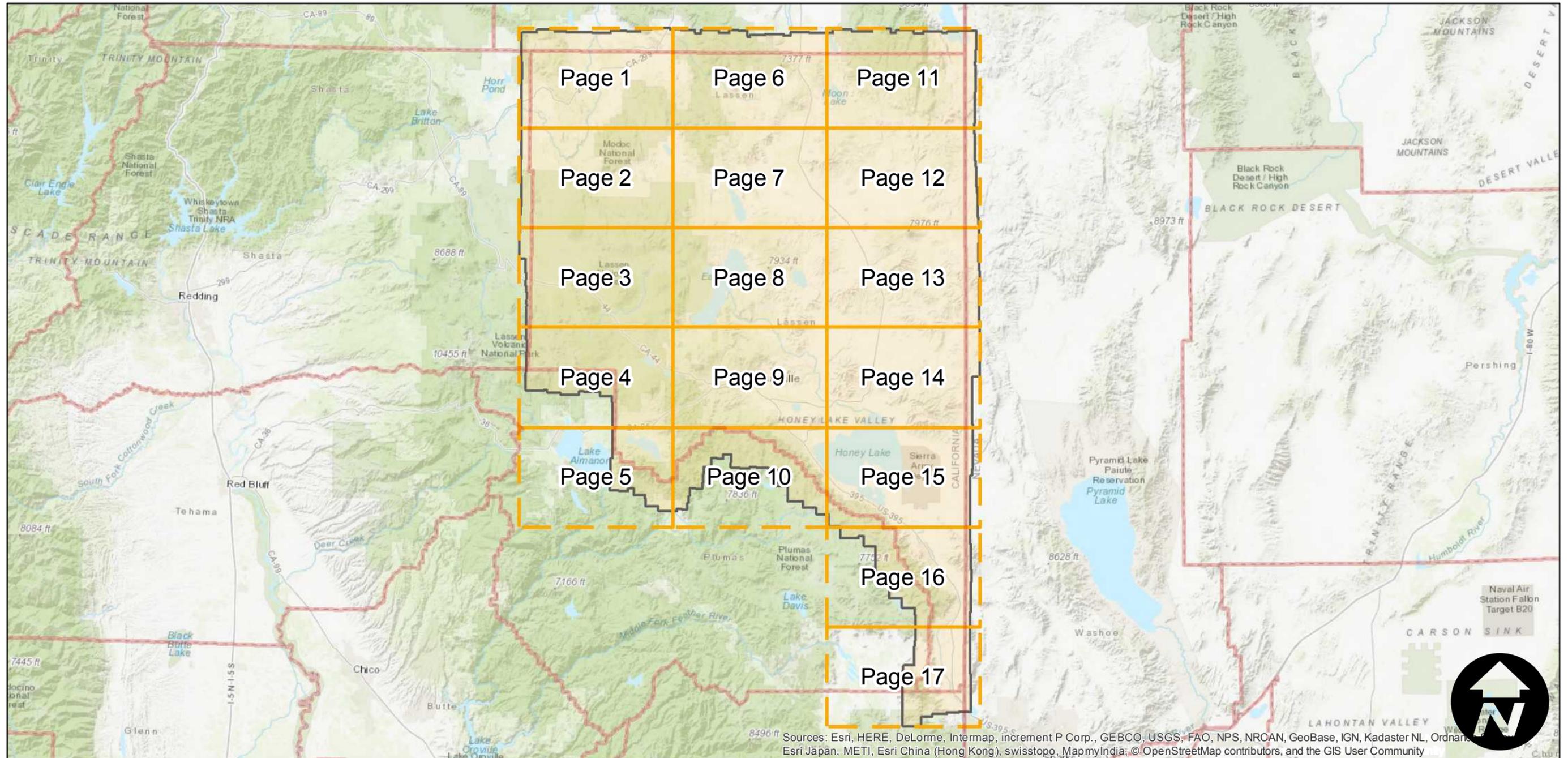
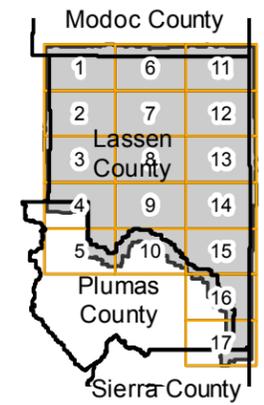
# BUV-1954

Counties: Lassen, Modoc, Sierra, Plumas  
 Flight date(s): 08-28-1954 to 11-19-1954  
 Scale: 1:20,000  
 Overlap: 60%

Note: Coverage of Lassen County except from Round Valley Reservoir to Harston Lake. Coverage includes Modoc, Plumas, Sierra, Bieber, Evans Place, Sheephead, Karlo, Milford, and Omira.

Complete Metadata:  
<http://www.library.ucsb.edu/map-imagery-lab/aerial-photography-information>

## FLIGHT LOCATION



0 20 40 80 Miles

Index to Aerial Photography  
 Page of 17

Scale of this index: 1:1,050,000

Sources: Esri, HERE, DeLorme, Intermap, increment P Corp., GEBCO, USGS, FAO, NPS, NRCAN, GeoBase, IGN, Kadaster NL, Ordnance Survey, Esri Japan, METI, Esri China (Hong Kong), swisstopo, MapmyIndia, © OpenStreetMap contributors, and the GIS User Community

# BUV-1954

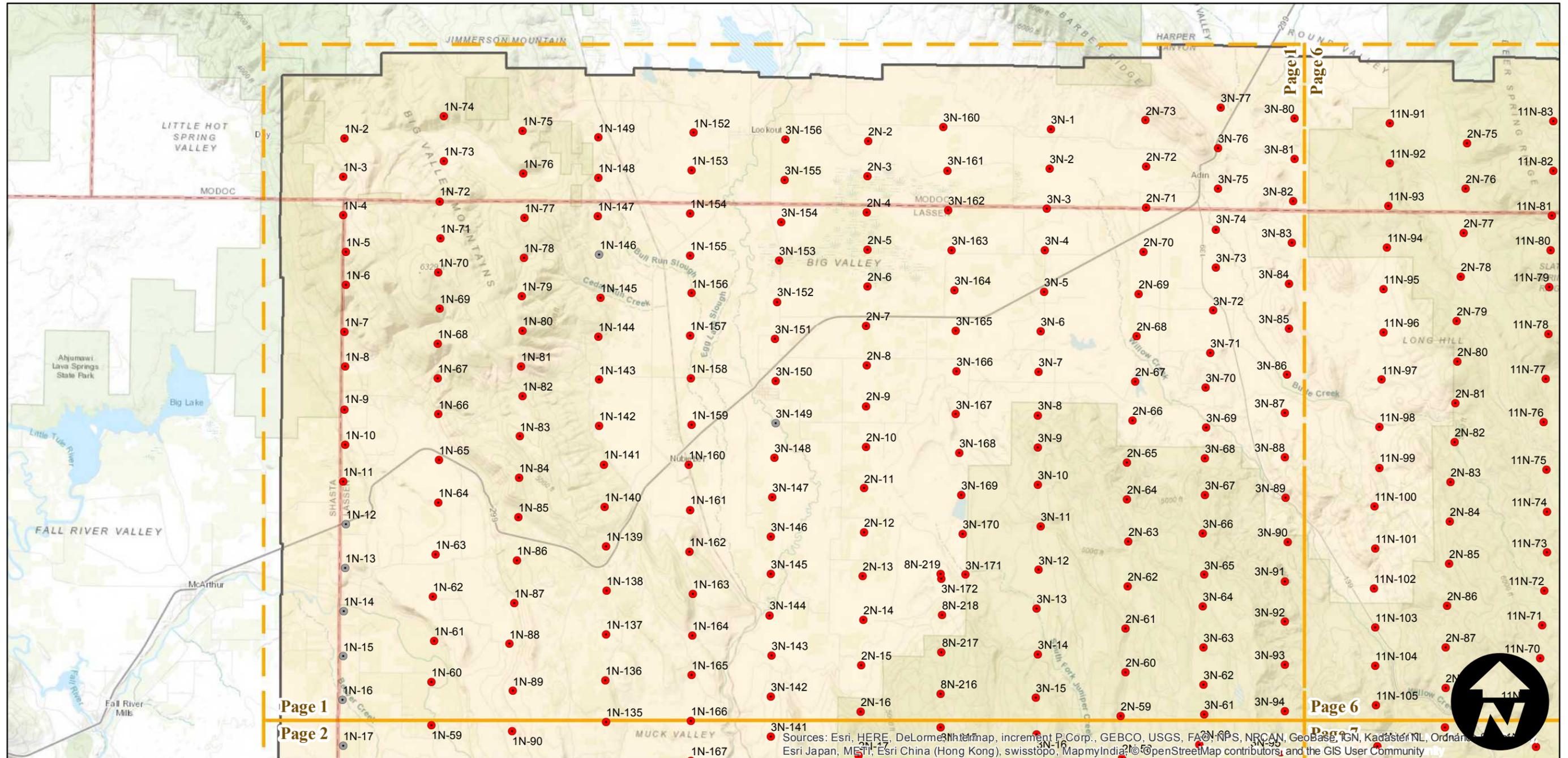
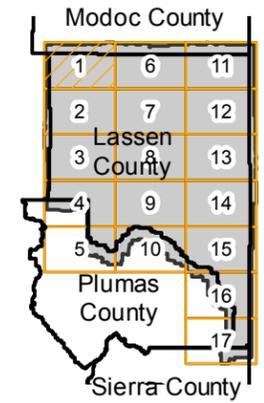
Counties: Lassen, Modoc, Sierra, Plumas  
 Flight date(s): 08-28-1954 to 11-19-1954  
 Scale: 1:20,000  
 Overlap: 60%

Complete Metadata:  
<http://www.library.ucsb.edu/map-imagery-lab/aerial-photography-information>

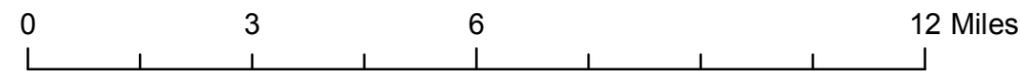
Note: Coverage of Lassen County except from Round Valley Reservoir to Harston Lake. Coverage includes Modoc, Plumas, Sierra, Bieber, Evans Place, Sheephead, Karlo, Milford, and Omira.

- MIL owns frame
- MIL does not own frame

## FLIGHT LOCATION



Sources: Esri, HERE, DeLorme, Mapbox, Aerial, GeoEye, IGN, Kadaster NL, Ordnance Survey, Esri Japan, METI, Esri China (Hong Kong), swisstopo, MapmyIndia, © OpenStreetMap contributors, and the GIS User Community



Index to Aerial Photography  
 Page 1 of 17

Scale of this index: 1:155,000

# BUV-1954

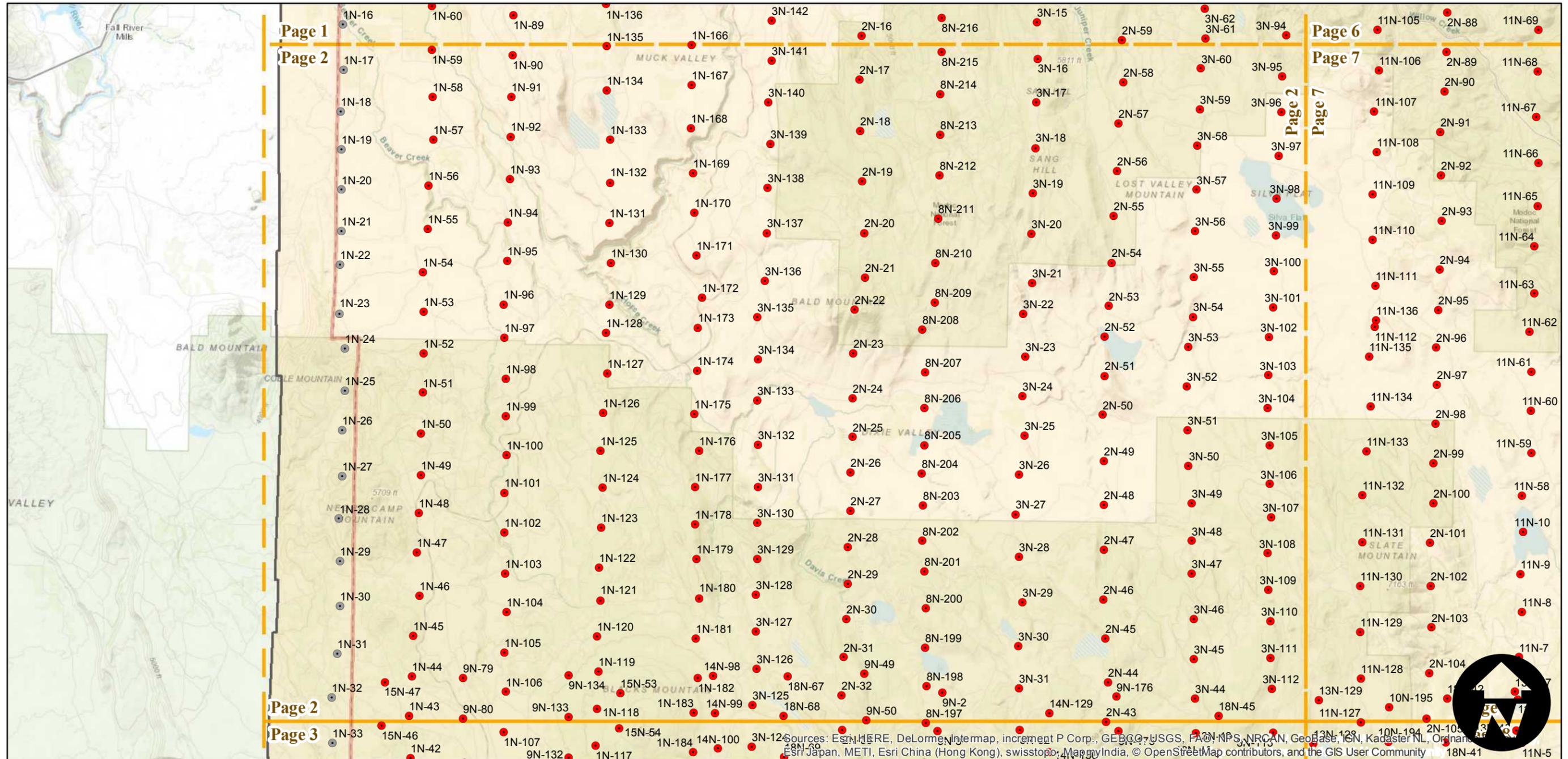
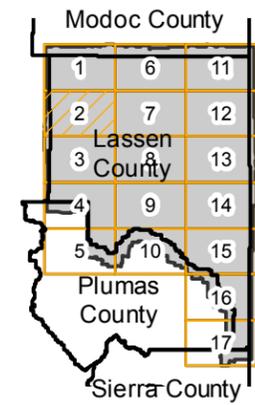
Counties: Lassen, Modoc, Sierra, Plumas  
 Flight date(s): 08-28-1954 to 11-19-1954  
 Scale: 1:20,000  
 Overlap: 60%

Complete Metadata:  
<http://www.library.ucsb.edu/map-imagery-lab/aerial-photography-information>

Note: Coverage of Lassen County except from Round Valley Reservoir to Harston Lake. Coverage includes Modoc, Plumas, Sierra, Bieber, Evans Place, Sheepshead, Karlo, Milford, and Omira.

- MIL owns frame
- MIL does not own frame

## FLIGHT LOCATION



0 3 6 12 Miles

Index to Aerial Photography  
 Page 2 of 17

Scale of this index: 1:155,000

Sources: Esri, HERE, DeLorme, Intermap, increment P Corp., GEBCO, USGS, FAO, NPS, NRCAN, Geobase, IGN, Kadaster NL, Ordnance Survey, Esri Japan, METI, Esri China (Hong Kong), swisstopo, Mapbox India, © OpenStreetMap contributors, and the GIS User Community

# BUV-1954

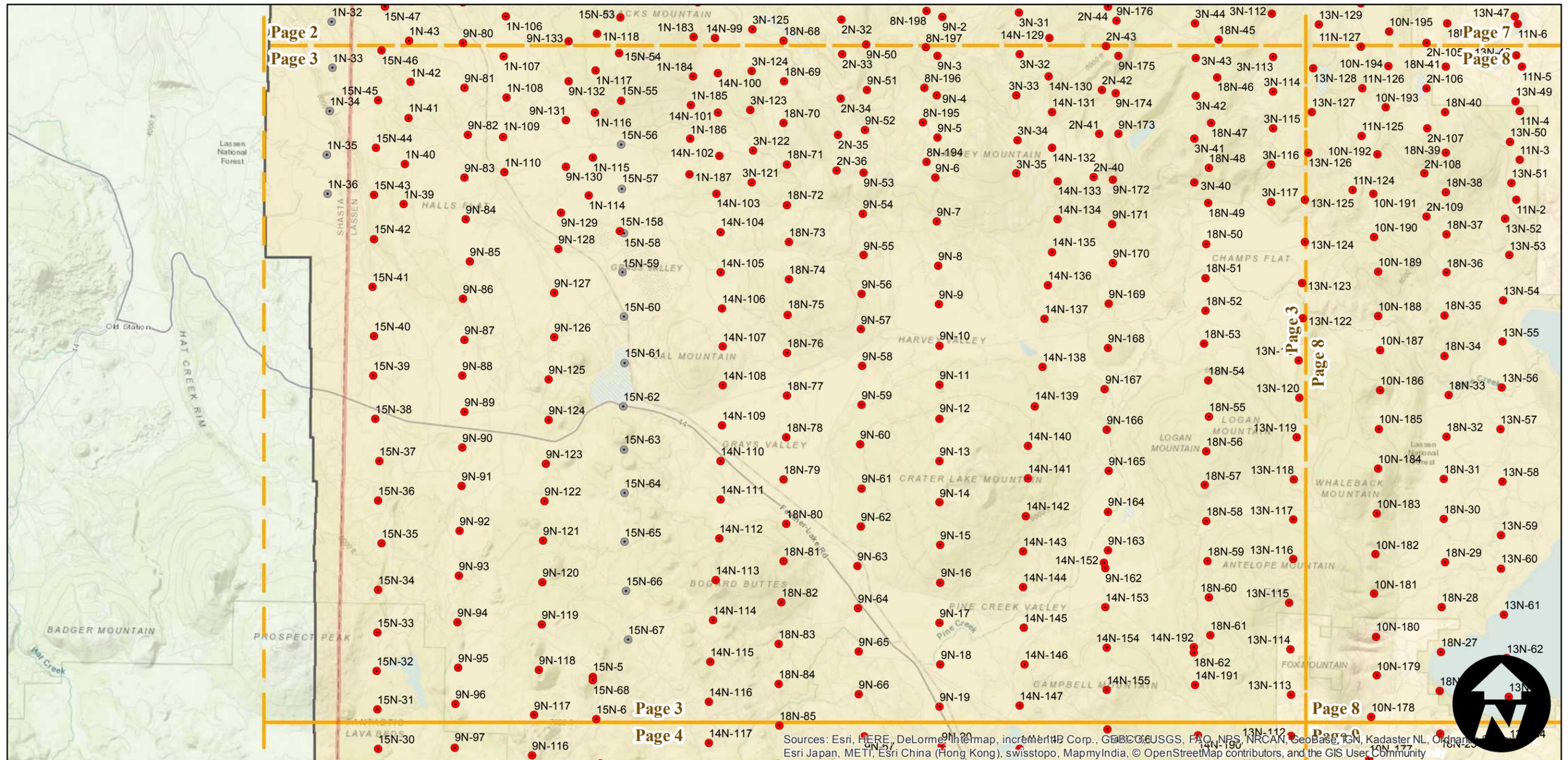
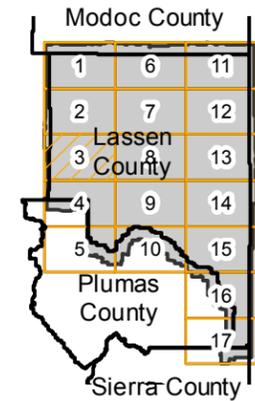
Counties: Lassen, Modoc, Sierra, Plumas  
 Flight date(s): 08-28-1954 to 11-19-1954  
 Scale: 1:20,000  
 Overlap: 60%

Complete Metadata:  
<http://www.library.ucsb.edu/map-imagery-lab/aerial-photography-information>

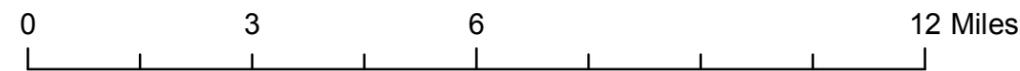
Note: Coverage of Lassen County except from Round Valley Reservoir to Harston Lake. Coverage includes Modoc, Plumas, Sierra, Bieber, Evans Place, Sheephead, Karlo, Milford, and Omira.

- MIL owns frame
- MIL does not own frame

## FLIGHT LOCATION



Sources: Esri, HERE, DeLorme, Intermap, increment P Corp., GEBCO, USGS, FAO, NPS, NRCAN, GeBCO, IGN, Kadaster NL, Ordnance Survey, Esri Japan, METI, Esri China (Hong Kong), swisstopo, MapmyIndia, © OpenStreetMap contributors, and the GIS User Community



Index to Aerial Photography  
 Page 3 of 17

Scale of this index: 1:155,000

# BUV-1954

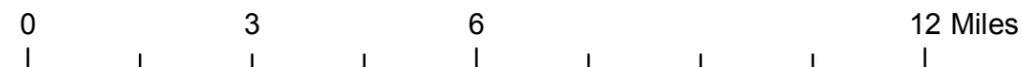
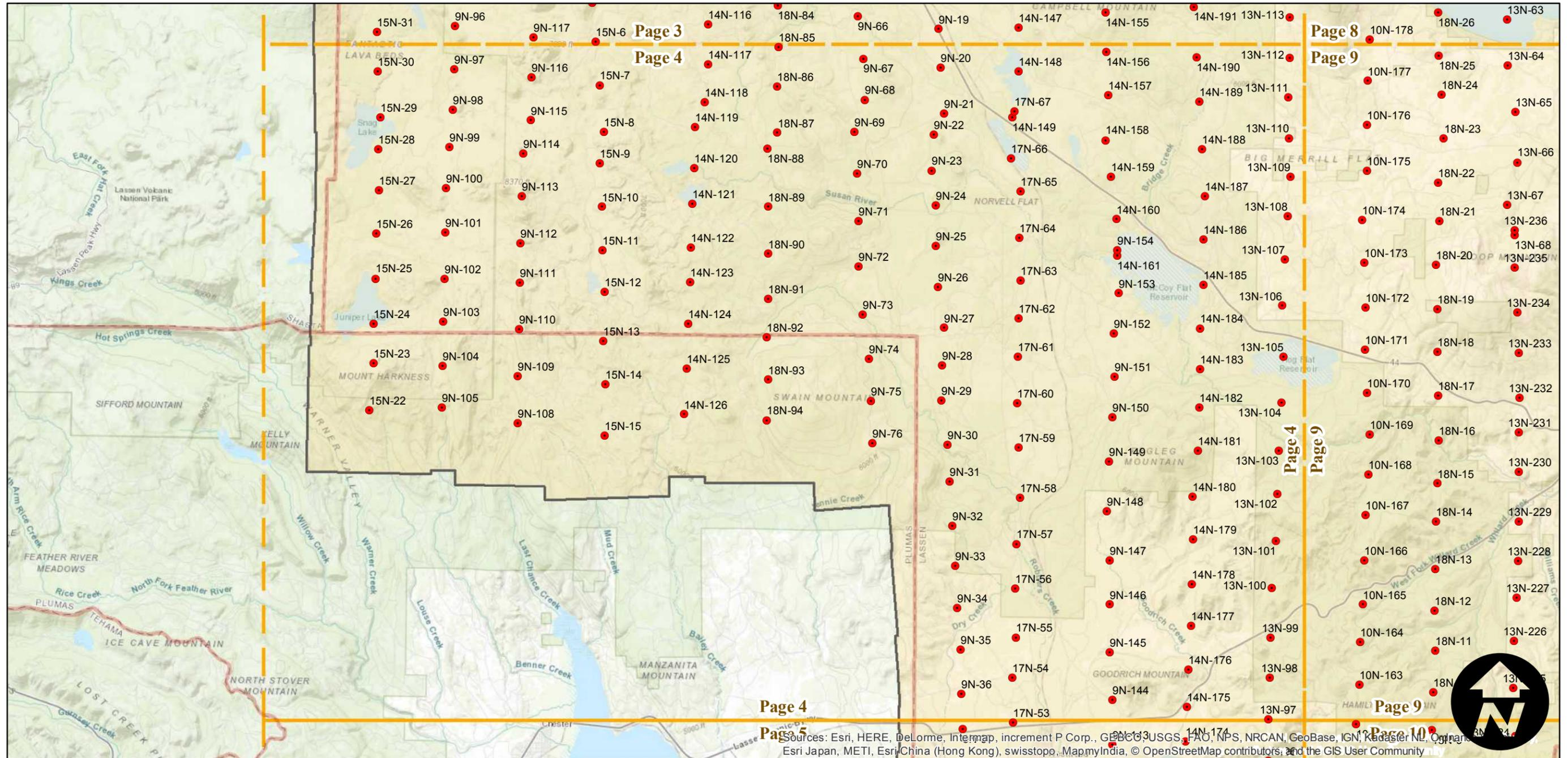
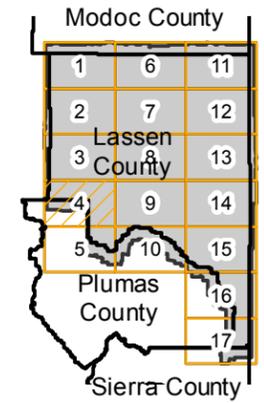
Counties: Lassen, Modoc, Sierra, Plumas  
 Flight date(s): 08-28-1954 to 11-19-1954  
 Scale: 1:20,000  
 Overlap: 60%

Complete Metadata:  
<http://www.library.ucsb.edu/map-imagery-lab/aerial-photography-information>

Note: Coverage of Lassen County except from Round Valley Reservoir to Harston Lake. Coverage includes Modoc, Plumas, Sierra, Bieber, Evans Place, Sheephead, Karlo, Milford, and Omira.

- MIL owns frame
- MIL does not own frame

## FLIGHT LOCATION



Sources: Esri, HERE, DeLorme, Intermap, increment P Corp., GEBCO, USGS, FAO, NPS, NRCAN, GeoBase, IGN, Kadaster NL, Ordnance Survey, Esri Japan, METI, Esri China (Hong Kong), swisstopo, MapmyIndia, © OpenStreetMap contributors, and the GIS User Community

# BUV-1954

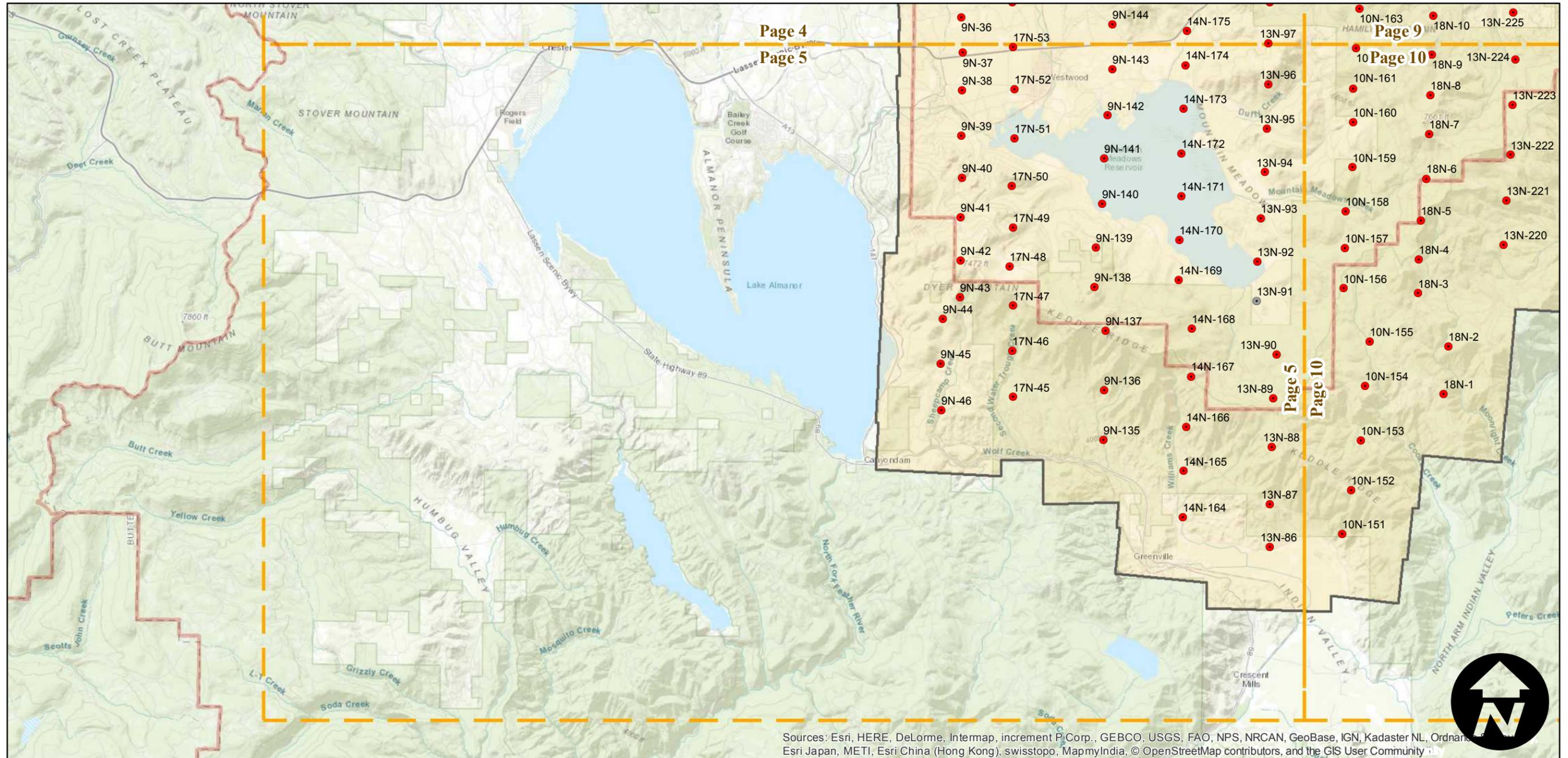
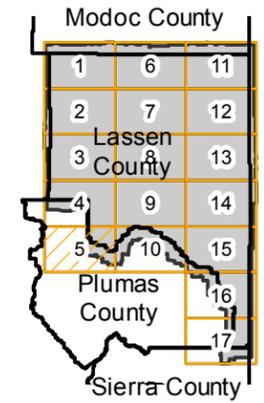
Counties: Lassen, Modoc, Sierra, Plumas  
 Flight date(s): 08-28-1954 to 11-19-1954  
 Scale: 1:20,000  
 Overlap: 60%

Complete Metadata:  
<http://www.library.ucsb.edu/map-imagery-lab/aerial-photography-information>

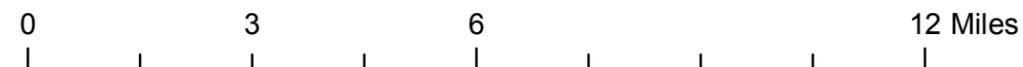
Note: Coverage of Lassen County except from Round Valley Reservoir to Harston Lake. Coverage includes Modoc, Plumas, Sierra, Bieber, Evans Place, Sheephead, Karlo, Milford, and Omira.

- MIL owns frame
- MIL does not own frame

## FLIGHT LOCATION



Sources: Esri, HERE, DeLorme, Intermap, increment P Corp., GEBCO, USGS, FAO, NPS, NRCAN, GeoBase, IGN, Kadaster NL, Ordnance Survey, Esri Japan, METI, Esri China (Hong Kong), swisstopo, MapmyIndia, © OpenStreetMap contributors, and the GIS User Community



Index to Aerial Photography  
 Page 5 of 17

Scale of this index: 1:155,000

# BUV-1954

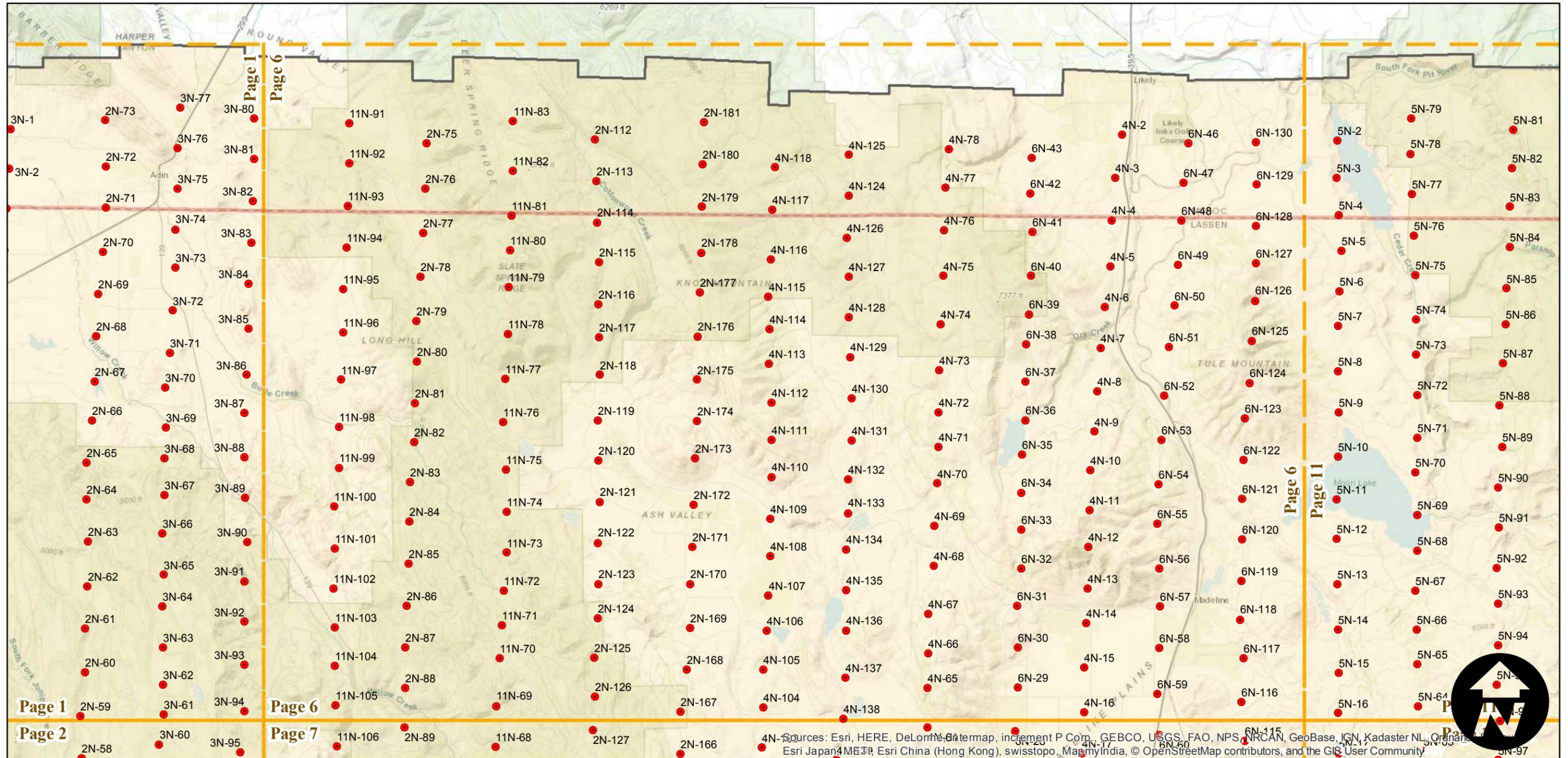
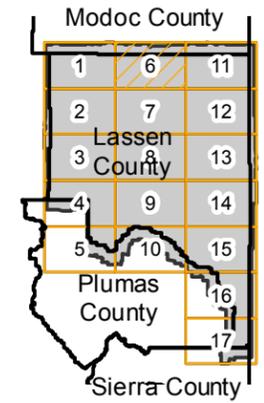
Counties: Lassen, Modoc, Sierra, Plumas  
 Flight date(s): 08-28-1954 to 11-19-1954  
 Scale: 1:20,000  
 Overlap: 60%

Complete Metadata:  
<http://www.library.ucsb.edu/map-imagery-lab/aerial-photography-information>

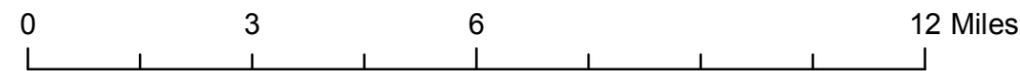
Note: Coverage of Lassen County except from Round Valley Reservoir to Harston Lake. Coverage includes Modoc, Plumas, Sierra, Bieber, Evans Place, Sheephead, Karlo, Milford, and Omira.

- MIL owns frame
- MIL does not own frame

## FLIGHT LOCATION



4N- Sources: Esri, HERE, DeLorme, Mapbox, TomTom, Swatch, GEBCO, USGS, FAO, NPS, NRCAN, GeoBase, IGN, Kadaster NL, Ordnance Survey, Esri Japan, METI, Esri China (Hong Kong), swisstopo, MapmyIndia, © OpenStreetMap contributors, and the GIS User Community



# BUV-1954

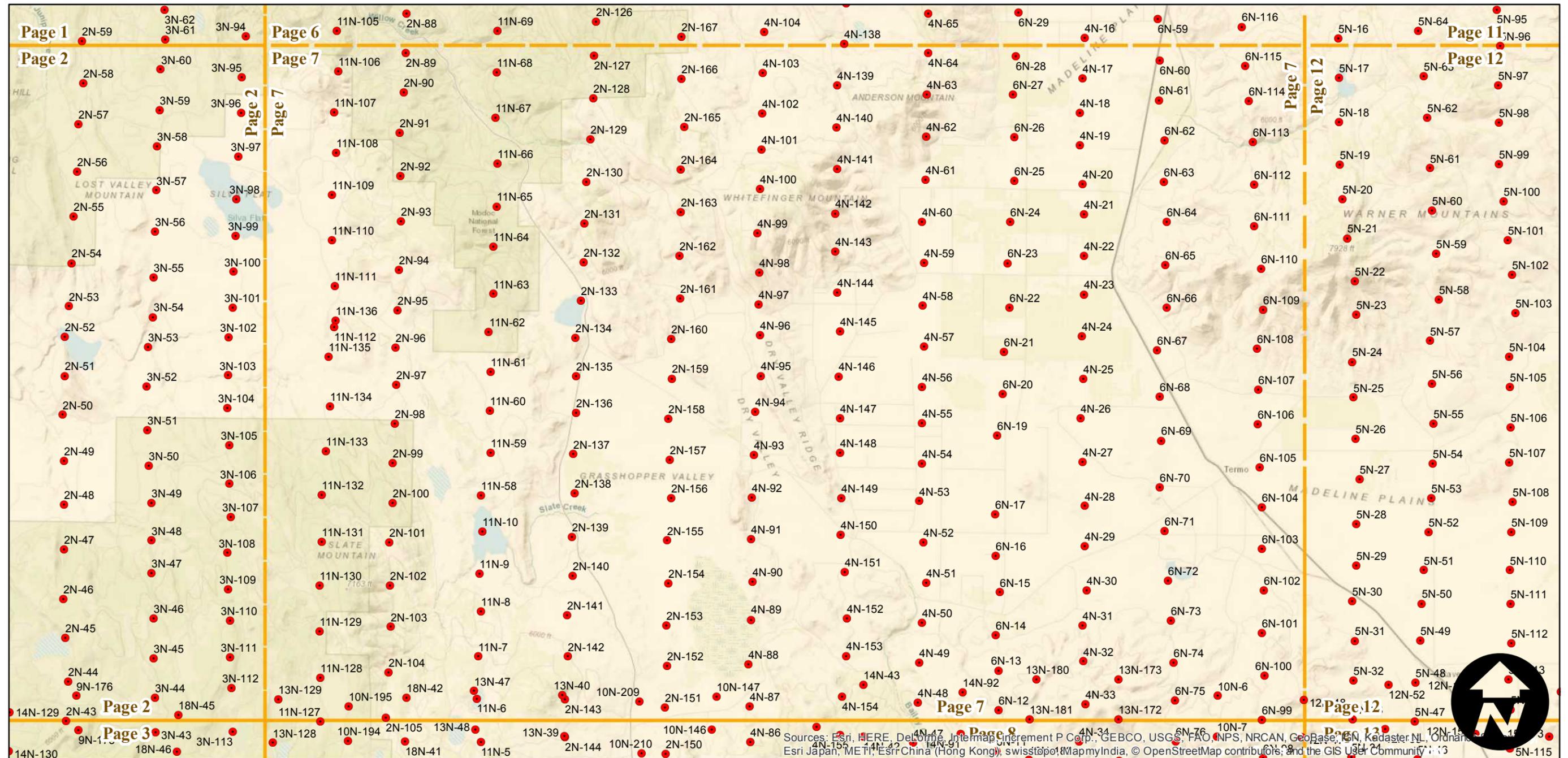
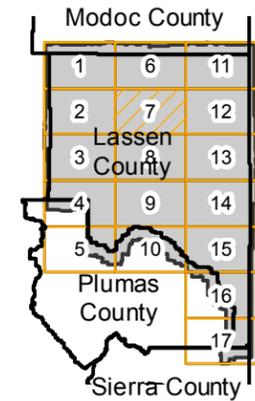
Counties: Lassen, Modoc, Sierra, Plumas  
 Flight date(s): 08-28-1954 to 11-19-1954  
 Scale: 1:20,000  
 Overlap: 60%

Complete Metadata:  
<http://www.library.ucsb.edu/map-imagery-lab/aerial-photography-information>

Note: Coverage of Lassen County except from Round Valley Reservoir to Harston Lake. Coverage includes Modoc, Plumas, Sierra, Bieber, Evans Place, Sheephead, Karlo, Milford, and Omira.

- MIL owns frame
- MIL does not own frame

## FLIGHT LOCATION





# BUV-1954

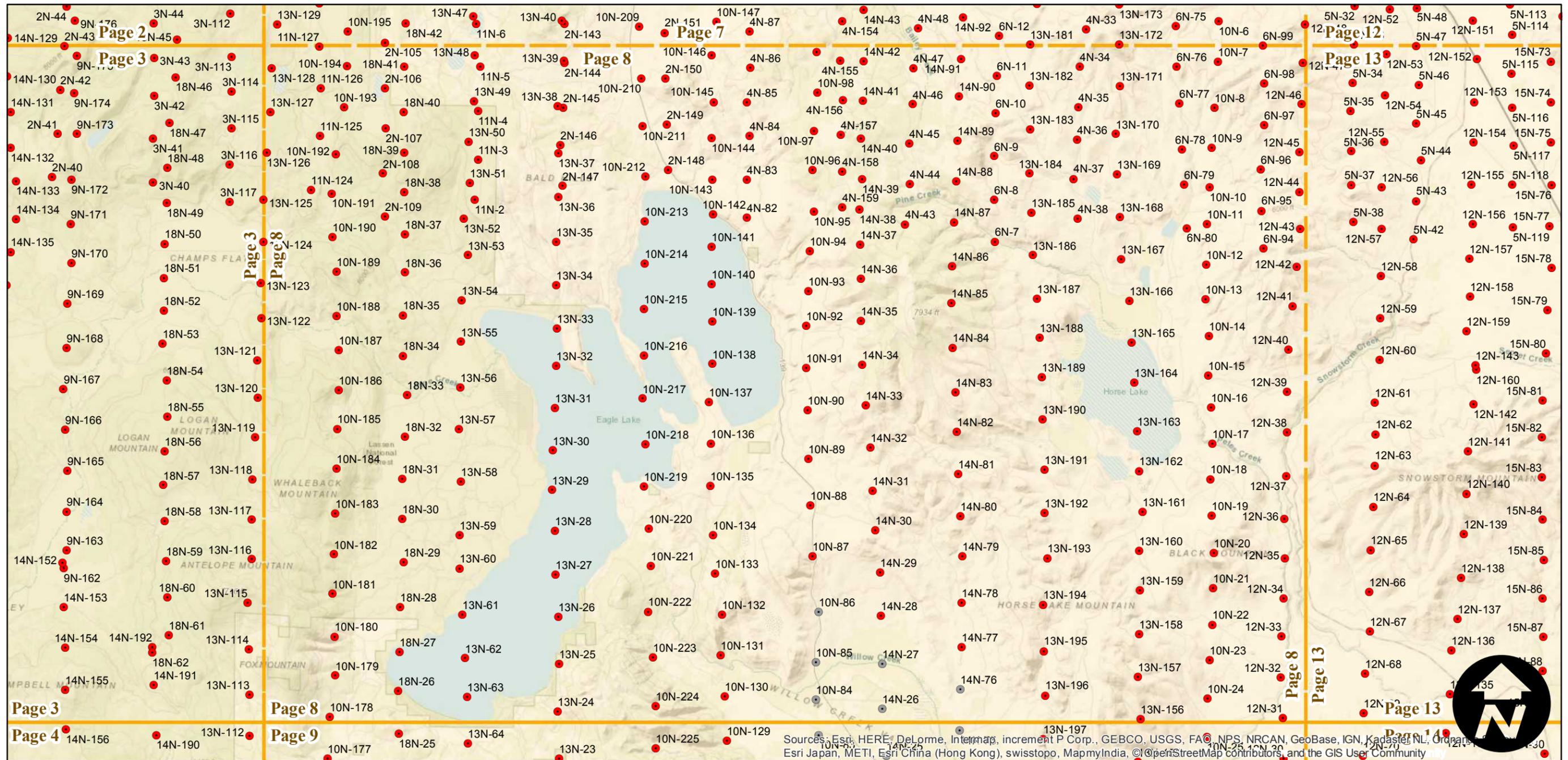
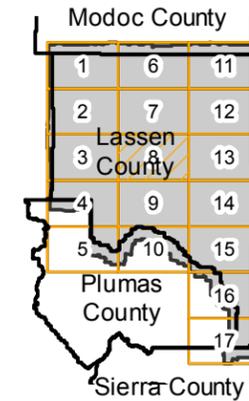
Counties: Lassen, Modoc, Sierra, Plumas  
 Flight date(s): 08-28-1954 to 11-19-1954  
 Scale: 1:20,000  
 Overlap: 60%

Note: Coverage of Lassen County except from Round Valley Reservoir to Harston Lake. Coverage includes Modoc, Plumas, Sierra, Bieber, Evans Place, Sheephead, Karlo, Milford, and Omira.

Complete Metadata:  
<http://www.library.ucsb.edu/map-imagery-lab/aerial-photography-information>

- MIL owns frame
- MIL does not own frame

## FLIGHT LOCATION



0 3 6 12 Miles

Index to Aerial Photography  
 Page 8 of 17

Scale of this index: 1:155,000

Sources: Esri, HERE, DeLorme, Intermap, increment P Corp., GEBCO, USGS, FAO, NPS, NRCAN, GeoBase, IGN, Kadaster NL, Ordnance Survey, Esri Japan, METI, Esri China (Hong Kong), swisstopo, MapmyIndia, ©OpenStreetMap contributors, and the GIS User Community

# BUV-1954

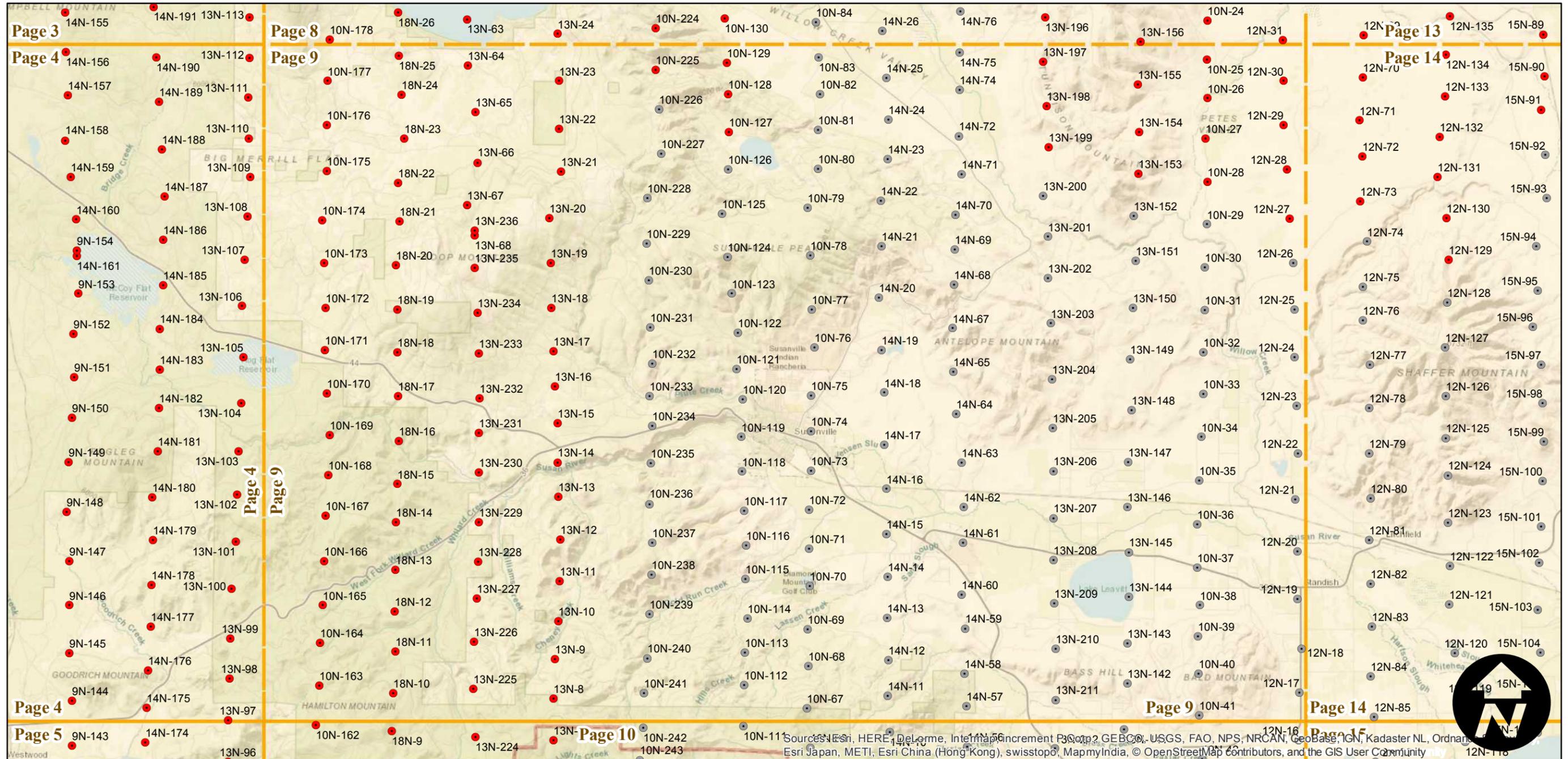
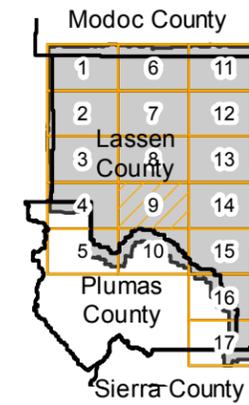
Counties: Lassen, Modoc, Sierra, Plumas  
 Flight date(s): 08-28-1954 to 11-19-1954  
 Scale: 1:20,000  
 Overlap: 60%

Complete Metadata:  
<http://www.library.ucsb.edu/map-imagery-lab/aerial-photography-information>

Note: Coverage of Lassen County except from Round Valley Reservoir to Harston Lake. Coverage includes Modoc, Plumas, Sierra, Bieber, Evans Place, Sheepshead, Karlo, Milford, and Omira.

- MIL owns frame
- MIL does not own frame

## FLIGHT LOCATION



0 3 6 12 Miles

Index to Aerial Photography  
 Page 9 of 17

Scale of this index: 1:155,000

Sources: Esri, HERE, DeLorme, Intermap, increment P Corp., GEBCO, USGS, FAO, NPS, NRCAN, Geobase, IGN, Kadaster NL, Ordnance Survey, Esri Japan, METI, Esri China (Hong Kong), swisstopo, MapmyIndia, © OpenStreetMap contributors, and the GIS User Community

# BUV-1954

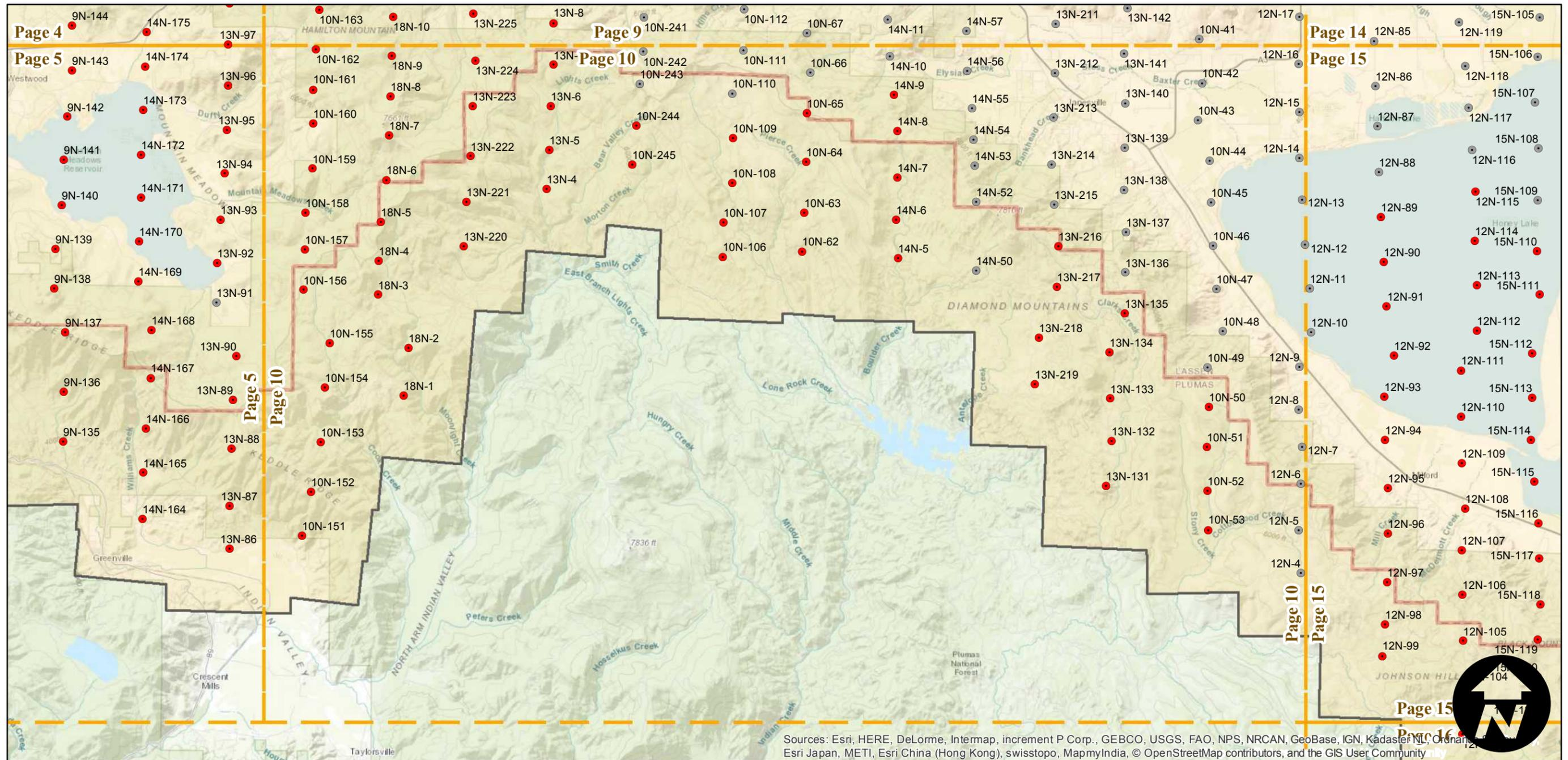
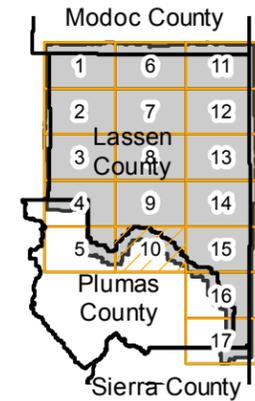
Counties: Lassen, Modoc, Sierra, Plumas  
 Flight date(s): 08-28-1954 to 11-19-1954  
 Scale: 1:20,000  
 Overlap: 60%

Complete Metadata:  
<http://www.library.ucsb.edu/map-imagery-lab/aerial-photography-information>

Note: Coverage of Lassen County except from Round Valley Reservoir to Harston Lake. Coverage includes Modoc, Plumas, Sierra, Bieber, Evans Place, Sheephead, Karlo, Milford, and Omira.

- MIL owns frame
- MIL does not own frame

## FLIGHT LOCATION



Sources: Esri, HERE, DeLorme, Intermap, increment P Corp., GEBCO, USGS, FAO, NPS, NRCAN, GeoBase, IGN, Kadaster NL, Ordnance Survey, Esri Japan, METI, Esri China (Hong Kong), swisstopo, MapmyIndia, © OpenStreetMap contributors, and the GIS User Community

0 3 6 12 Miles

Index to Aerial Photography  
 Page 10 of 17

Scale of this index: 1:155,000

# BUV-1954

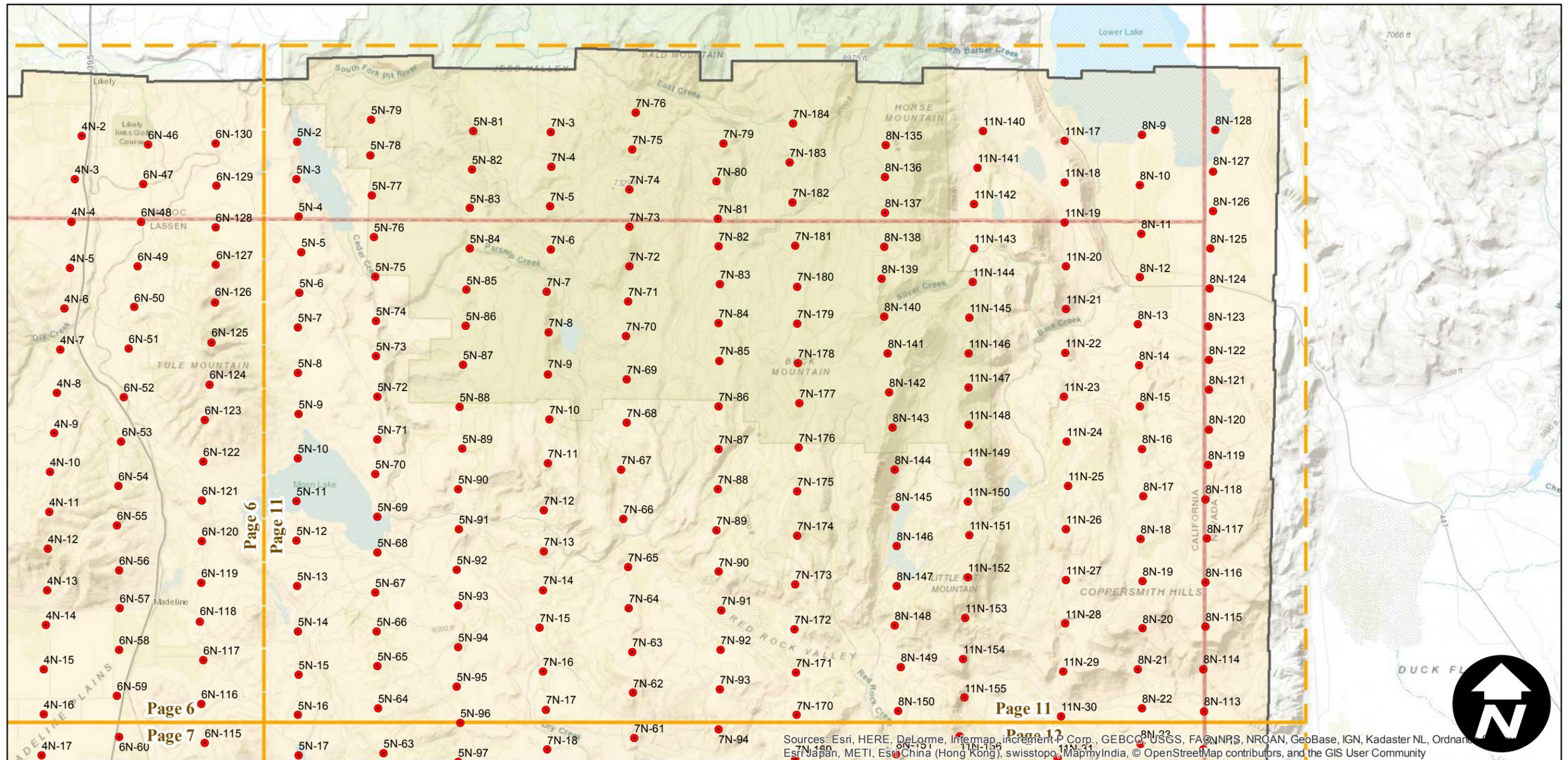
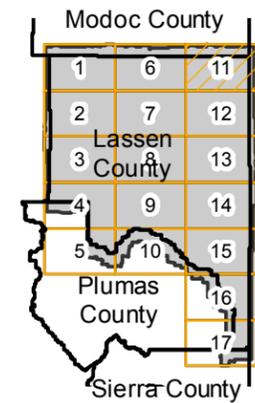
Counties: Lassen, Modoc, Sierra, Plumas  
 Flight date(s): 08-28-1954 to 11-19-1954  
 Scale: 1:20,000  
 Overlap: 60%

Complete Metadata:  
<http://www.library.ucsb.edu/map-imagery-lab/aerial-photography-information>

Note: Coverage of Lassen County except from Round Valley Reservoir to Harston Lake. Coverage includes Modoc, Plumas, Sierra, Bieber, Evans Place, Sheephead, Karlo, Milford, and Omira.

- MIL owns frame
- MIL does not own frame

## FLIGHT LOCATION



Sources: Esri, HERE, DeLorme, Intermap, increment P Corp., GEBCO, USGS, FAO, NPS, NRCAN, GeoBase, IGN, Kadaster NL, Ordnance Survey, Esri Japan, METI, Esri China (Hong Kong), swisstopo, MapmyIndia, © OpenStreetMap contributors, and the GIS User Community

0 3 6 12 Miles

Index to Aerial Photography  
 Page 11 of 17

Scale of this index: 1:155,000

# BUV-1954

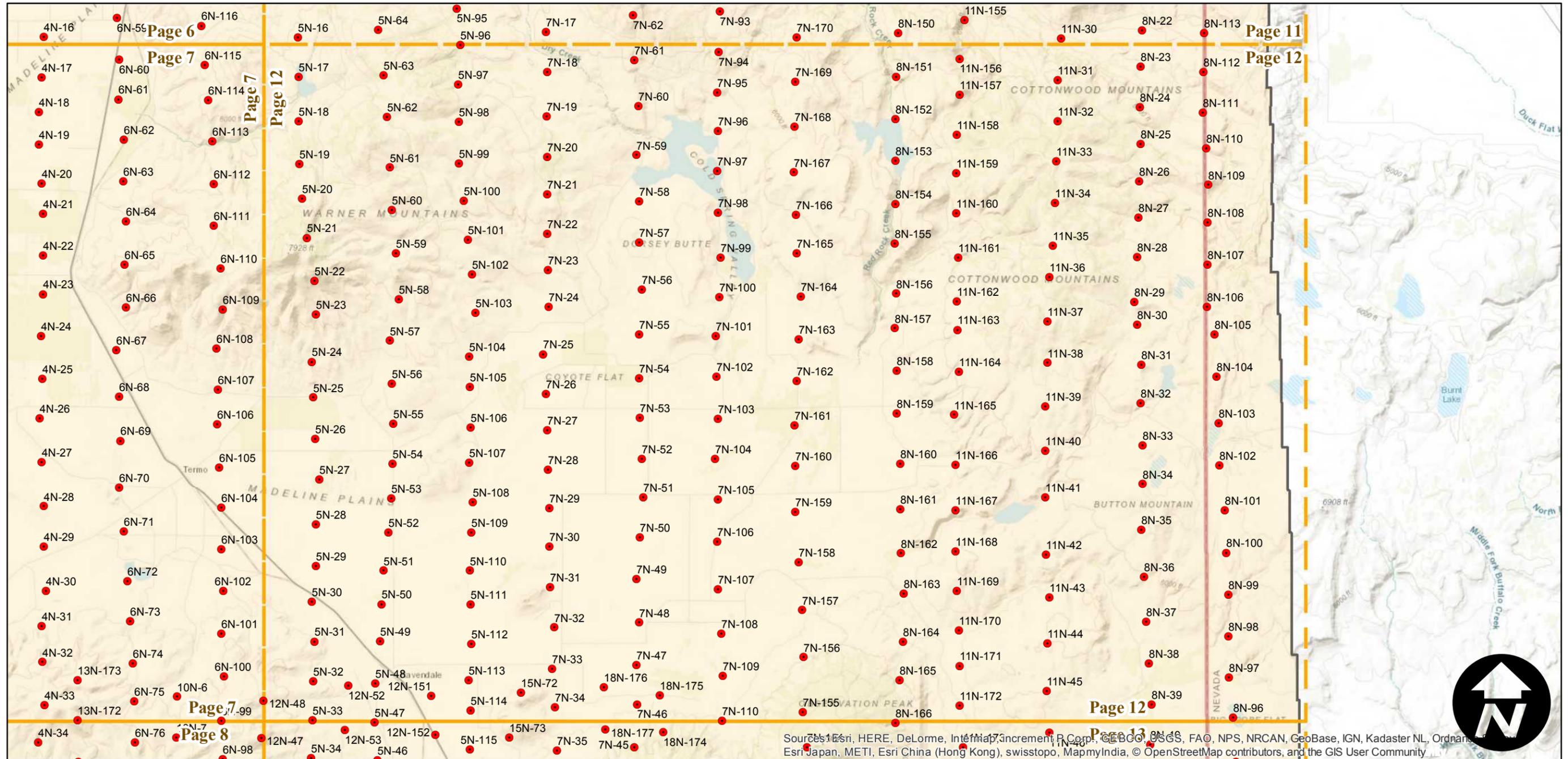
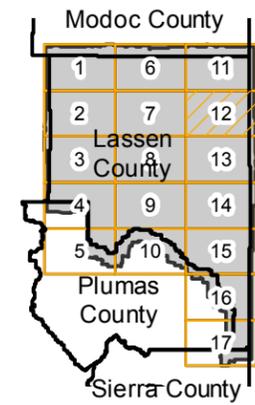
Counties: Lassen, Modoc, Sierra, Plumas  
 Flight date(s): 08-28-1954 to 11-19-1954  
 Scale: 1:20,000  
 Overlap: 60%

Complete Metadata:  
<http://www.library.ucsb.edu/map-imagery-lab/aerial-photography-information>

Note: Coverage of Lassen County except from Round Valley Reservoir to Harston Lake. Coverage includes Modoc, Plumas, Sierra, Bieber, Evans Place, Sheephead, Karlo, Milford, and Omira.

- MIL owns frame
- MIL does not own frame

## FLIGHT LOCATION



Sources: Esri, HERE, DeLorme, Intermap, increment P Corp., GEBCO, USGS, FAO, NPS, NRCAN, GeoBase, IGN, Kadaster NL, Ordnance Survey, Esri Japan, METI, Esri China (Hong Kong), swisstopo, MapmyIndia, © OpenStreetMap contributors, and the GIS User Community



0 3 6 12 Miles

Index to Aerial Photography  
 Page 12 of 17

Scale of this index: 1:155,000

# BUV-1954

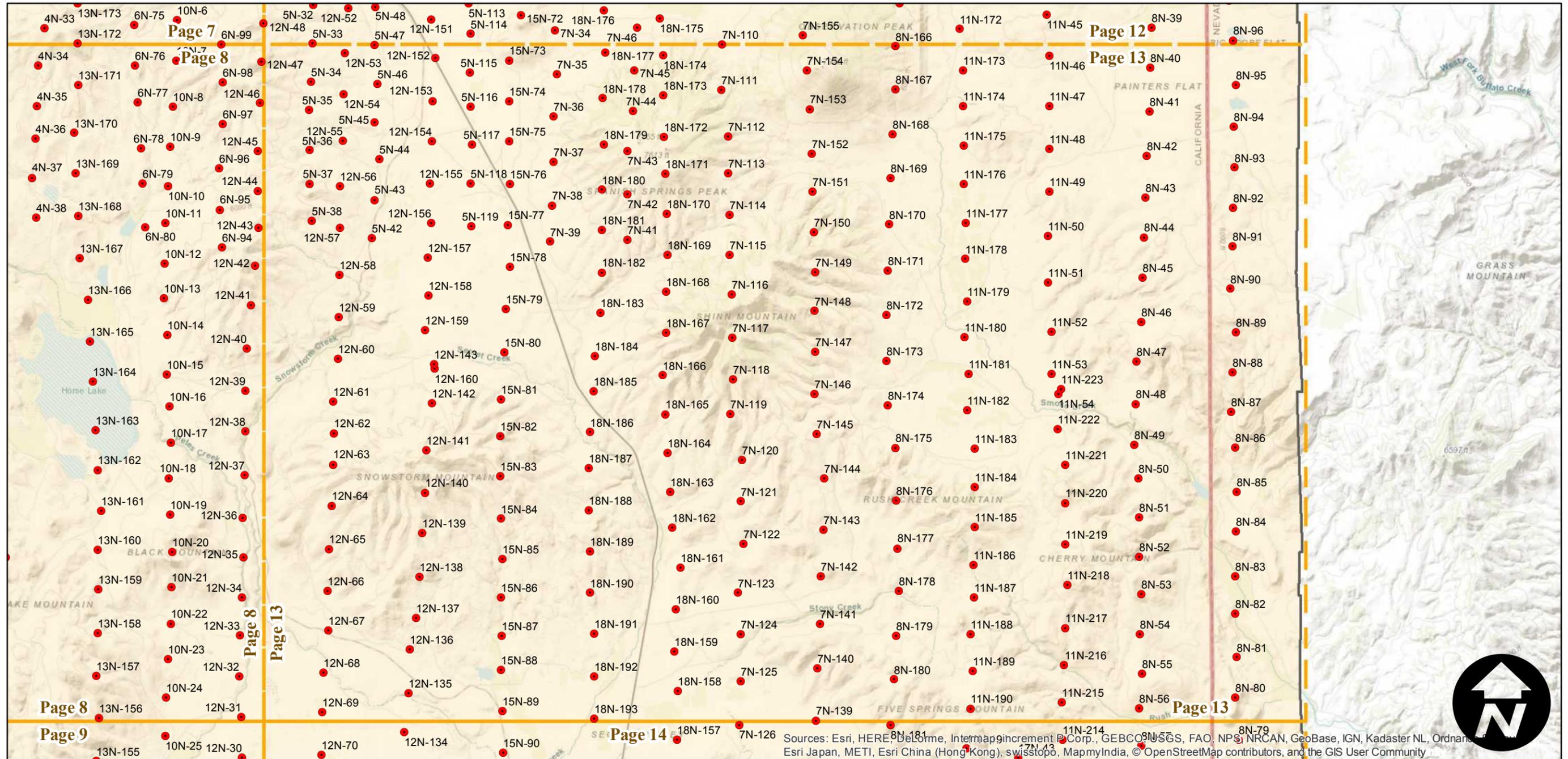
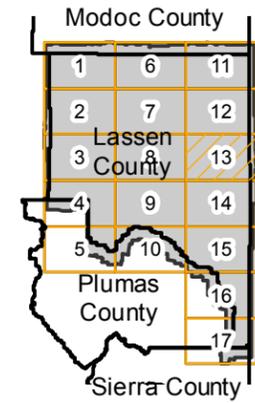
Counties: Lassen, Modoc, Sierra, Plumas  
 Flight date(s): 08-28-1954 to 11-19-1954  
 Scale: 1:20,000  
 Overlap: 60%

Complete Metadata:  
<http://www.library.ucsb.edu/map-imagery-lab/aerial-photography-information>

Note: Coverage of Lassen County except from Round Valley Reservoir to Harston Lake. Coverage includes Modoc, Plumas, Sierra, Bieber, Evans Place, Sheephead, Karlo, Milford, and Omira.

- MIL owns frame
- MIL does not own frame

## FLIGHT LOCATION



0 3 6 12 Miles

Index to Aerial Photography  
 Page 13 of 17

Scale of this index: 1:155,000

Sources: Esri, HERE, DeLorme, Intermap, increment P Corp., GEBCO, USGS, FAO, NPS, NRCAN, GeoBase, IGN, Kadaster NL, Ordnance Survey, Esri Japan, METI, Esri China (Hong Kong), swisstopo, MapmyIndia, © OpenStreetMap contributors, and the GIS User Community

# BUV-1954

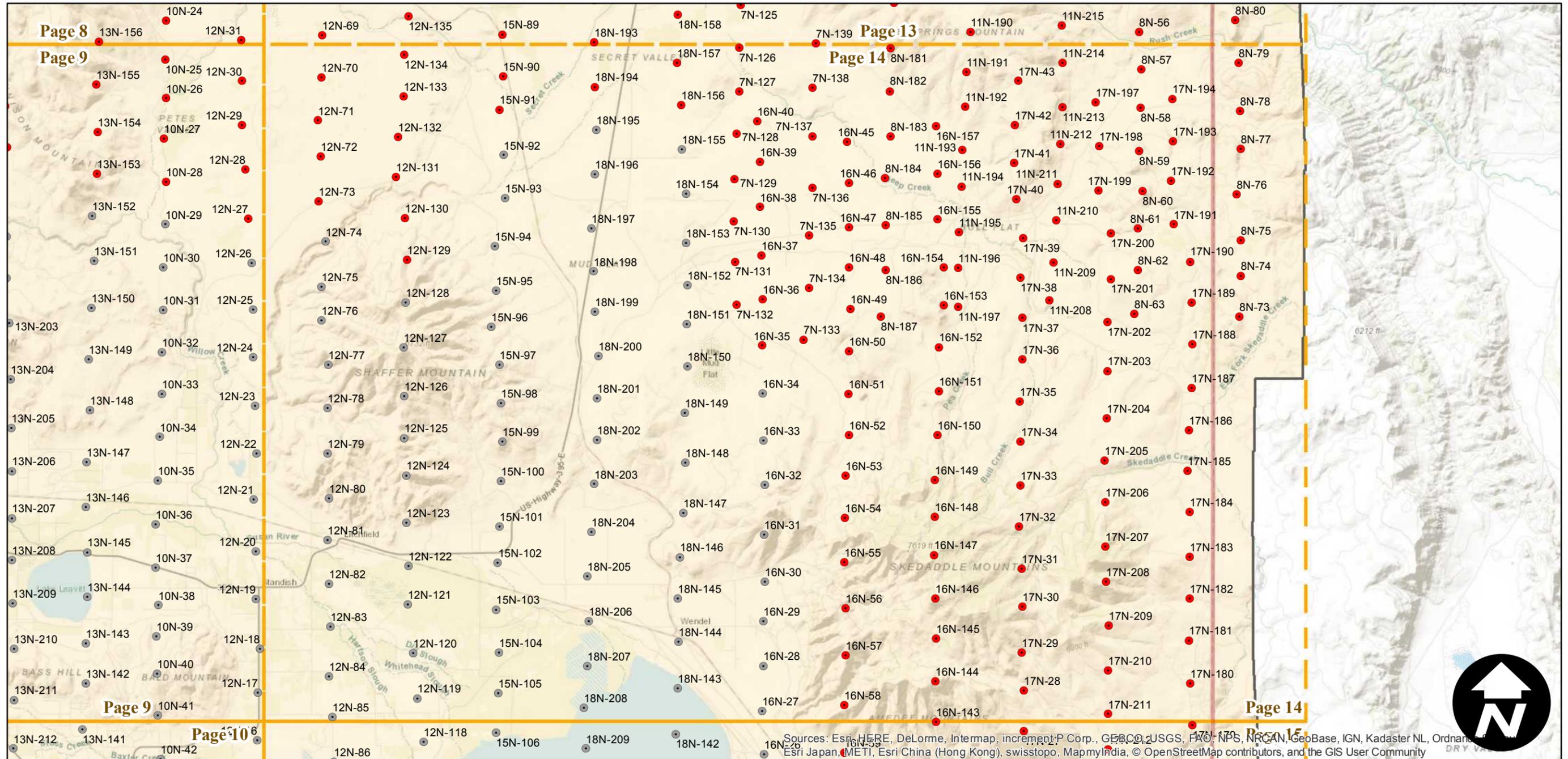
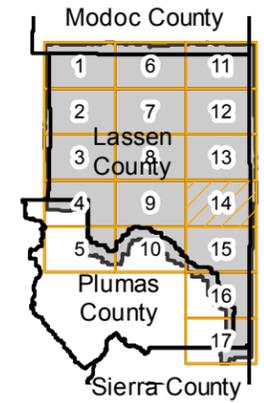
Counties: Lassen, Modoc, Sierra, Plumas  
 Flight date(s): 08-28-1954 to 11-19-1954  
 Scale: 1:20,000  
 Overlap: 60%

Complete Metadata:  
<http://www.library.ucsb.edu/map-imagery-lab/aerial-photography-information>

Note: Coverage of Lassen County except from Round Valley Reservoir to Harston Lake. Coverage includes Modoc, Plumas, Sierra, Bieber, Evans Place, Sheepshhead, Karlo, Milford, and Omira.

- MIL owns frame
- MIL does not own frame

## FLIGHT LOCATION



0 3 6 12 Miles

Index to Aerial Photography  
 Page 14 of 17

Scale of this index: 1:155,000

Sources: Esri, HERE, DeLorme, Intermap, increment P Corp., GEBCO, USGS, FAO, NPS, NRCAN, GeoBase, IGN, Kadaster NL, Ordnance Survey, Esri Japan, METI, Esri China (Hong Kong), swisstopo, MapmyIndia, © OpenStreetMap contributors, and the GIS User Community

# BUV-1954


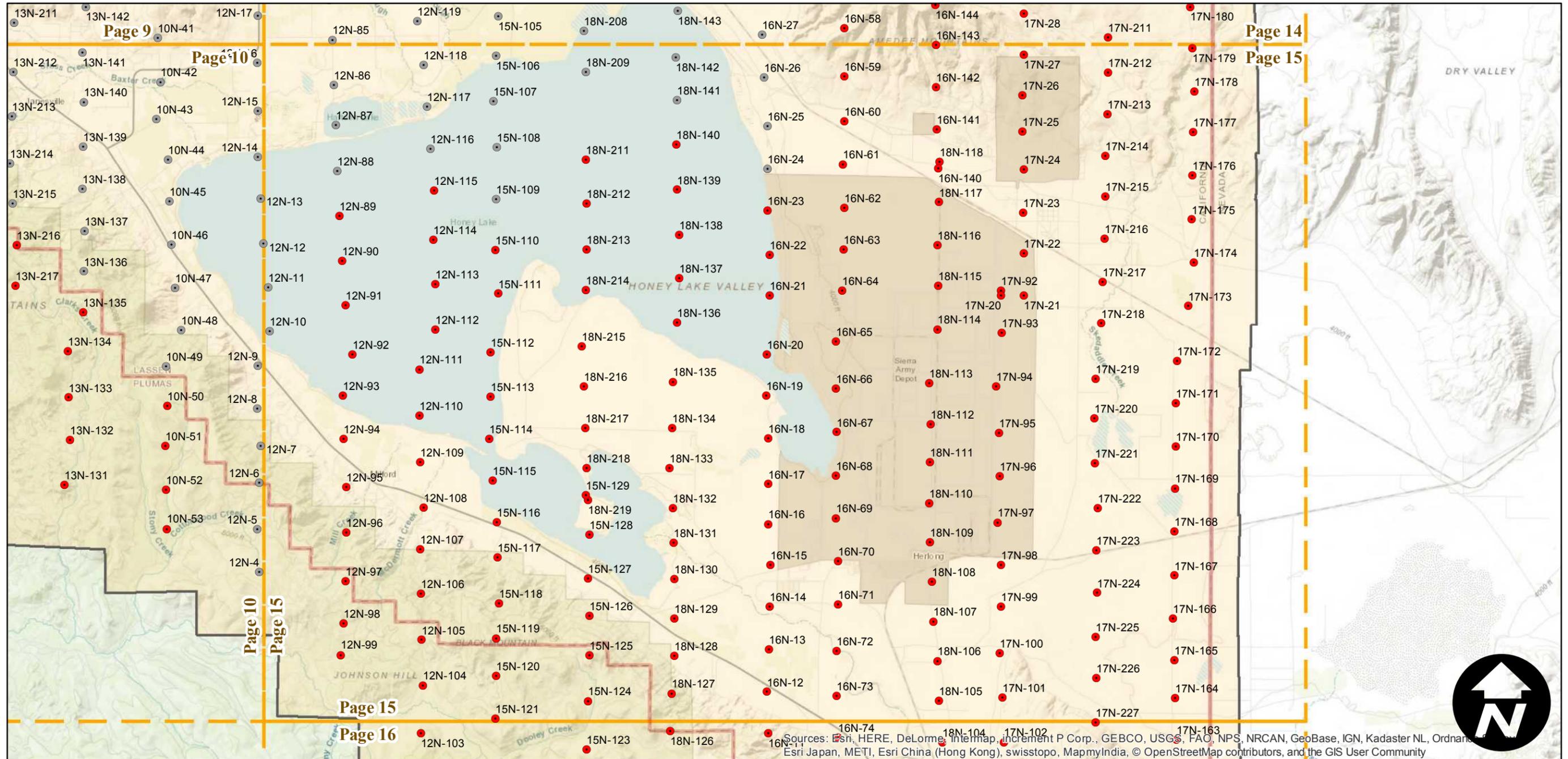
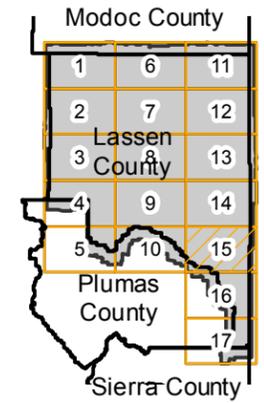
Counties: Lassen, Modoc, Sierra, Plumas  
 Flight date(s): 08-28-1954 to 11-19-1954  
 Scale: 1:20,000  
 Overlap: 60%

Note: Coverage of Lassen County except from Round Valley Reservoir to Harston Lake. Coverage includes Modoc, Plumas, Sierra, Bieber, Evans Place, Sheephead, Karlo, Milford, and Omira.

Complete Metadata:  
<http://www.library.ucsb.edu/map-imagery-lab/aerial-photography-information>

- MIL owns frame
- MIL does not own frame

## FLIGHT LOCATION



Index to Aerial Photography  
 Page 15 of 17

Scale of this index: 1:155,000

Sources: Esri, HERE, DeLorme, Intermap, increment P Corp., GEBCO, USGS, FAO, NPS, NRCAN, GeoBase, IGN, Kadaster NL, Ordnance Survey, Esri Japan, METI, Esri China (Hong Kong), swisstopo, MapmyIndia, © OpenStreetMap contributors, and the GIS User Community





# BUV-1954

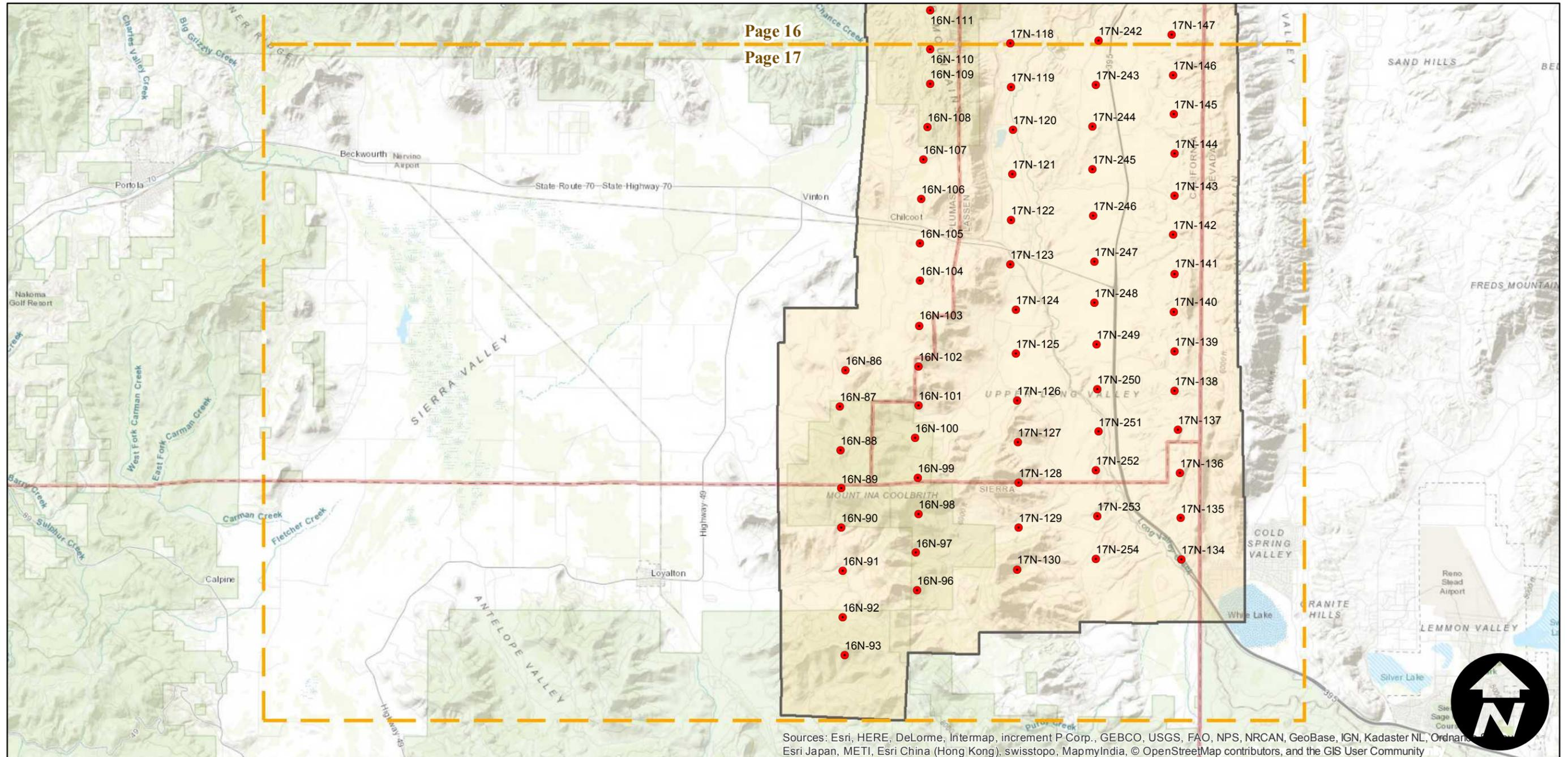
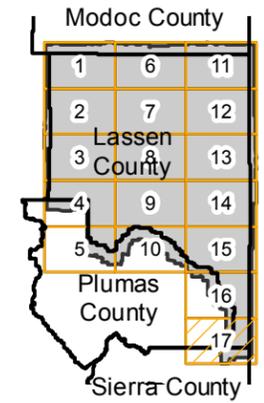
Counties: Lassen, Modoc, Sierra, Plumas  
 Flight date(s): 08-28-1954 to 11-19-1954  
 Scale: 1:20,000  
 Overlap: 60%

Complete Metadata:  
<http://www.library.ucsb.edu/map-imagery-lab/aerial-photography-information>

Note: Coverage of Lassen County except from Round Valley Reservoir to Harston Lake. Coverage includes Modoc, Plumas, Sierra, Bieber, Evans Place, Sheephead, Karlo, Milford, and Omira.

- MIL owns frame
- MIL does not own frame

## FLIGHT LOCATION



Sources: Esri, HERE, DeLorme, Intermap, increment P Corp., GEBCO, USGS, FAO, NPS, NRCAN, GeoBase, IGN, Kadaster NL, Ordnance Survey, Esri Japan, METI, Esri China (Hong Kong), swisstopo, MapmyIndia, © OpenStreetMap contributors, and the GIS User Community

